Detection and Analysis of Oil Spill using Image Processing

Myssar Jabbar Hammood AL-BATTBOOTTI, Nicolae GOGA, Iuliana MARIN

Faculty of Engineering in Foreign Languages University POLITEHNICA of Bucharest UPB, Bucharest Romania

Abstract—Thousands of oil spills occur every year on offshore oil production platforms. Moreover, ships that crosses rivers to reach the harbor cause spills each year. The current study focuses on IRAQI marine and rivers, especially Al-Bakr, Khor al-Amaya, ABOT oil terminal and SHAT AL-Arab river inside Al Başrah oil terminal. In order to mitigate and manage oil spill impacts, an unmanned aerial vehicle has proven to be a valuable tool in mitigating and managing incidents. To achieve high accuracy, the objective of the current research is to analyze captured images for rivers, identify oil pollution and determine its location. The images were taken from the Iraqi Regional Organization for the Protection, General Company for Ports of Iraq, Iraqi Ministry of Environment and online websites. In the current paper is presented a software framework for detecting oil spills, pollution in rivers and other kinds of garbage. The framework based on artificial intelligence is divided into two parts: a training model and an operational model. In the training model part, a machine learning model is applied, which is one of the fastest and most accurate methods, integrated inside PipelineMLML. Thus, the object detection technique used can identify one or more categories of objects in a picture or video. Furthermore, the locations of objects can be identified with the help of neural networks. In the operational mode, models can identify oil spills in images.

Keywords—PipelineMLML; oil spill; artificial intelligence; machine learning

I. INTRODUCTION

Oil spills damage the environment, destroy natural resources, and harm public health. The environment is often exposed to huge pollution following oil spill incidents. As proof of the significant pollution risk associated with offshore oil and shipping crude oil products through these waters, one only needs to consider the British Petroleum Deepwater Horizon incident in 2010 and the huge marine disaster. The information technology era has always been important for different industries, therefore, software systems based on machine learning models have been developed to perform object detection in the past years. The accuracy and efficiency of object detection improved dramatically with the advent of machine learning and deep learning. As a result, these technologies were pivotal for the advancement of computers. The common programming library, PipelineMLML, is designed to enhance the accuracy and reliability of an object detection system.

Deep neural networks (DNN), convolutional neural networks (CNN) have gained fame for their ability to process visual data. Recently, sensor image-based Artificial intelligence has become a key component in a wide range of software applications because of its capability to solve several problems [7]. It can, for example, identify objects and recognize them as one of these issues. A set of applications that use these features are autonomous driving, video surveillance, and healthcare [8, 9, 10].

The current research combines these advances in artificial intelligence, especially in the detection and recognition of objects in the oil and gas industry in order to avoid unwanted incidents based on video monitoring and machine learning. Drones are used to capture photographs or video of the observed regions which oil spills can occur. The triggered files are uploaded on the system's framework to be further analyzed and visualized from a ground station by an oil and gas expert. Machine learning models have been created for two cases, when an oil spill happens in the environment, as well as when it is not present. The models are used to be consumed and to predict the occurrence of oil spill disasters. The overall solution is appropriate spill management and continuous surveillance, speeding up the decision making process. Drones can quickly collect critical data. A big challenge, like reflectance can be solve by adding to the drone's camera a polarizing filter. The problem of oil dissolution is tackled by our solution, as it analyzed four factors, namely a normal spill, areas of water color retreat, leaks in surrounding soil based on their color and crude oil spills.

The limitations of the proposed solution are given by battery life and weather conditions, like extreme wind. Gasoline engines for drones can be an alternative, but they will be noisy and emit exhaust.

Due to there being no effective method of automatic detection for oil pipelines, it forces oil companies to dedicate a lot of human resources to patrol them manually [1]. As a result, operating costs of enterprises are high, while the used detection methods cannot stop oil pollution. This is because manual checks or different technologies that exist are not able to detect oil spills on time.

In the current study the design and development of an intelligent and automated method for detecting oil spills using image merge with deep convolutional neural networks (DCNNs) and a cluster of algorithms. By using these technologies, one of the most effective solutions for identifying and recognizing spills can be created. In summary, this study contributes to: 1. provide a method to ensure a smooth and uninterrupted flow of river environments monitoring; 2. provide full vision and awareness of oil pollution and different garbage.

The paper is organized according to the following structure: Section 2 describes related work regarding object detectors based on ML.NET, Artificial intelligence detection. Section 3 specifies the materials and methods included in the current paper, concerning drone data. The processing model method is outlined in Section 4. Section 5 mentions usage of the detection method and discusses the results obtained based on experimental analysis. Finally, Section 6 summarizes the main conclusions drawn from the current study, while Section 7 details the ideas for future development of the applied detection, recognition, and tracking algorithms.

II. LITERATURE REVIEW

Geographic information systems, spatial statistical methods and computational modeling are used to assess the impacts of oil spills [11, 12, 13, 14, 15]. Special attention must be provided in order to monitor and predict the appearance, existence of oil spills that endanger the marine environment, having a crucial impact over time.

Several closely related works have been analyzed in the context of oil spills in the surrounding environment. Existent state-of-the-art models for oil spill risk assessment include multiple factors and focus on uncertainty. A research regarding the Baltic Sea spills from ship wrecks included into its state-of-the-art model a probabilistic calculation of the sum of factors (construction work, corrosion, diving, earth quakes, military activity, ship traffic, extreme weather and trawling) that can lead to dangerous consequences [21]. The gap which exists in this model, but is considered by our proposed system is that real-time events happen in a short amount of time and drones ease decision making. Other oil spill models [22] do not consider oil dissolution [23, 24]. The paper's model analysis this factor, along with watercolor retreat areas and learks in surrounding soil.

A solution used in Brazil involved the usage of radars in order to determine marine oil rig spills as well as it can determine features and feed based on a logistic regression classifier method [2]. The methods included convolutional neural networks and logistic regression classifiers. The best results were obtained for vertical direction of electromagnetic waves, namely polarized ones. In the case of polarized images, more target information is obtained by the object as the light gets reflected [20]. Polarization ensured accuracy of the acquired image information.

Another research done by Germans and Mongolians focused on oil spill detection in the Caspian Sea, also based on radar images, the water surface images which presented dark slicks on a bright background were analyzed using the EnviView and NEST programs [3]. The outcomes were obtained after doing the comparison between their contamination and navigation maps. The training part of the machine learning algorithm consists in automatically image annotations and matching them with infrared images to generate a dataset, but the training stopped when the neural network has failures when it cannot improve during five consecutive epochs. 7 CNN segmentation architectures and 8 feature extractors are used during the analysis.

A researcher from Belgium [4] studied the Antwerp port environment using drones with thermal infrared cameras. As in paper [2], the used method involved convolutional neural networks. The accuracy reached 89% when involving infrared cameras for oil spill detection in water. A group of researchers from Algeria and France experienced a hybrid swarm UAV monitoring, The UAV swarm plan the trajectory and gather nautical data based on a modified Boustrophedon algorithm, along with an unsupervised natural image classification.

Crude oil spillage is another factor which was analyzed in the current paper. Cases were reported in Southern Iraq, at Rumaila, Basra [18]. Based on the extracted soil samples, it was found that the international standard limits of heavy metals content were exceeded. The contaminated soil can affect the neighboring regions. Our research does not imply physical samples of soil. Real-time image processing coming from drones is sufficient to determine the risk of an oil spill.

A group of researchers studied the impact of crude oil spill using the multispectral satellite Landsat 8 OLI imagery [19]. The analysis was done using machine learning models. 1205 polluted vegetation and wetland hectares were studied during 2015-2018. In the following two years, based on the normalized difference vegetation index and chlorophyll index vegetation, it was found that the region started to recover according to remediation initiatives. The downside of the multispectral Landsat 8-OLI remote sensing imagery is that its' measurements are influenced by irradiance variation, sensor calibration and drift, atmospheric attenuation and radiance path. The drone of our solution can scan the observer region from distance, as well as closely. Moreover, the drone will be trained to navigate in regions with reflectance of the surrounding terrain.

The researcher did not study the influence of unmanned aerial vehicle (UAV) speed variations which have an effect upon the consumed energy [5], reaching a lower level of energy consumption. Another group of researchers from Latvia [6] also included a group strategy, as for paper [5], based on multi remote piloted aircrafts, such that oil spills are analyzed.

The previous mentioned papers are analyzed in Table 1 from the point of view of strengths and weaknesses. Our contribution is also specified as a comparison to the analyzed closely related work (selection made; similar conclusions can be drown for other reported research as well).

The result of the conducted analysis shows that the purpose of the current paper is clearly defined. Three core areas are combined to provide a solution to mitigate oil spills, sense danger at distance, determine geographic information and perform computational modeling.

PROPOSED SOLUTION								
Closely Comparison								
related work	Strength	Weakness	Our contribution					
Oil Rig Recognition Using Convolutional Neural Network on Sentinel-1 SAR Images [2]	 The system works in various weather conditions, as well as during night or day to detect spills by using synthetic aperture radar. False alarms are determined using a convolutional neural network based on several layers which are 	 Average accuracy of fifty sampling tests varied between 86.4% and 84.1% using the VGG- 16 and VGG-19 architectures. The used images were of average resolution and big swaths as result that will affect the 	 Our mean global accuracy based on the test of 127 situations reached 82.80%, while the precision was 87.55%. The images were of small dimensions, 275 x 183 pixels, such that they do not occupy a lot of space. 					
	named VGG- 16 and VGG- 19.	accuracy.						
Oil Spill Detection in the Kazakhstan Sector of the Caspian Sea with the Help of ENVISAT ASAR Data [3]	 According to the visual interpretation of ASAR ENVISAT radar images to determine oil pollution sources. Boundaries, bathymetry, coastline, infrastructure were determined using the ArcGIS program. 	 Radar images of sea surface captured during the period April-October can be used, because for the rest of the time, the area is covered with ice, making oil pollution identification impossible. For some cases, oil slicks detection based on radar screens can be difficult due to winds and streams which appear as dark spots. 	 Our proposed solution took into consideration 4 factors, namely normal oil spill, watercolor retreat areas, leaks in surrounding soil and crude oil spills. Different weather conditions were part of the analysed 127 scenarios. 					
Oil Spill Detection Using Machine Learning and Infrared Images [4]	 The study uses unmanned aerial vehicles and a thermal infrared camera to also be able to offer surveillance during nighttime. The created dataset is part of the convolutional neural network (CNN) training process. 	1. Images are classified based on pixel color value, determining the need of optimal weather conditions. Direct sunlight and other disturbances need to be avoided.	 The training model included a machine learning model. The operational model was based on PipelineMLML.NET. The images are classified based on a model that uses images for all four studied factors which are monitored in the current paper. Different whether conditions were taken into account. 					

TABLE I.	COMPARISON BETWEEN RELATED WORK AND CURRENT
	PROPOSED SOLUTION

Closely	Comparison		
related work	Strength	Weakness	Our contribution
Oil Spill Detection Using Multi Remote Piloted Aircraft for the Environmental Monitoring of Sea Aquatorium [6]	 Analysis of oil spill detection based on multi remote piloted aircrafts (RPA), namely UAV swarms. A Centralized multi-RPA algorithm is used to detect oil spills by applying a decision tree algorithm and ant colony algorithm. 	 Failure can appear in the case of a monitoring mission even if just a single RPA is not functional. The ant colony algorithm takes a long computational time. 	 Monitoring will be done independently by every drone. The computationa times will depend on the server side capabilities. The usee computer for the detection of oil spills was a Macbook Pro laptop with an i9 processor, 2.30 GHz and 16 GB RAM.
Spatio- Temporal Analysis of Oil Spill Impact and Recovery Pattern of Coastal Vegetation and Wetland Using Multispectral Satellite Landsat 8-OLI Imagery and Machine Learning Models [19]	 Crude oil detection based on Support Vector Machine and Random Forest machine learning models to classify polluted and nonpolluted vegetation and wetlands. Images were captured using a Landsat 8 OLI multispectral satellite due to low cloud cover. 	 Clouds can make the observed regions to become unreachable. Sun angle atmospheric correction was performed in order to acquire better quality images. 	 Drone monitoring can be done even during cloudy weather based on a cost-effective solution, compared t multispectral satellites. No sun angle atmospheric correction is needed.

III. FRAMEWORK OVERVIEW

A. Materials and Work Component

This research focus to determine oil spills relies upon images. At present, deep learning can be used to analyze images so that UAVs in the future work, are able to detect oil spills automatically and accurately.

The current paper describes a framework for object detection and recognition based on drones equipped with a high-resolution camera and gimbal path controller. The used computer for the simulation of the proposed framework was a Macbook Pro laptop with an i9 processor, 2.30 GHz, and 16 GB RAM. The framework uses computer neural networks to locate and recognize objects in images or videos in real-time. Object detection and recognition can be performed in many programming languages. In this paper, the algorithm is built using ML.NET, an open-source, cross-platform, and machine learning framework designed by Microsoft and publicly released in 2018 to offer the power of machine learning (ML)

to .NET applications to cover various scenarios, like sentiment analysis, oil price prediction, recommendations, and classification of images.

The system identifies the class of objects (oil pollution and illegal bilge water dumping), and their precise location. Classification can predict objects in an image. Object recognition and detection modules were designed for use with oil and gas pipelines. The solution can also be adapted to different environments by adjusting these frameworks according to the same structure.

B. Study Area

As part of Phase 2, part of the images with which the model is trained are taken from the deep sea south of Iraq (for a more detailed description of all areas from where images are taken for training see next section) the main oil harbor at Al Başrah [16], known as ABOT, the marine loading terminal for oil being located at almost 50 kilometers south-east the Al-Faw Peninsula, in the Persian Guf. Together with its other terminal, the Khawr al 'Amīyah Oil Terminal, KAAOT, both terminals offer the main export source for more than 80% of Iraq's gross domestic product. The SHAT AL-Arab river is used to reach the Al Başrah oil terminal and its fauna and flora are put in danger in case of a disaster, like an oil spill.

The exported crude oil which is produced in the southern Iraqi oil fields, is carried via three 1.2 m diameter pipelines to the southern part of the Al-Faw peninsula, as well as undersea to the ABOT platform [16]. One 1.2 m and two 0.81 m pipelines supply the KAAOT platform.

The facilities of ABOT are able to transfer daily up to 3 million barrels (Mbbl) of oil when all four supertanker berths operate at maximum capacity and have a maximum draft of 21 m [17]. Three single-point mooring systems (SPM) were included in the year 2012, each having a design rating of 800 thousand barrels of oil daily, and two additional SPMs to increase the total loading capacity to 6.4–6.6 Mbbl of oil per day [17]. The KAAOT facility possesses a shallower depth and its two berths can be used for Suezmax oil tankers with capacities up to 1 Mbbl and has a transfer capacity of about 240 kbbl of oil daily [17].

C. Oil Spill Dataset

In this research to identify oil spills, the dataset gathered with help of: 1) http://ropme.org (Regional Organization for the Protection - ROPME) was initially established in 1979, was convened in Kuwait, 1978. The Conference adopted in 1978 included the Action Plan for the Protection and Development of the Marine Environment and the Coastal Areas of Bahrain, Iran, Iraq, Kuwait, Oman, Qatar, Saudi Arabia and the United Arab Emirates the Kuwait Regional Convention for Cooperation on the Protection of the Marine Environment from Pollution. ROPME Information regards the geographic coordinates and timestamps of the pollution provided by the General Company for Ports of Iraq through the pollution department. 2) General Company for Ports of Iraq / pollution department; 3) Ministry of environment / Southern office; 4) online websites.

IV. PROCESSING MODEL METHOD

The current processing model used images taken from the Iraqi Regional Organization for the Protection, General Company for Ports of Iraq, Iraqi Ministry of Environment and online websites.

The future research will focus on how the raw dataset will be gathered from several aerial images. The trained model which was used in the current paper will analyze and identify an oil spill based on the main algorithm framework explained in the present article. The analysis process will be in real-time or after transferring data to the ground station. Moreover, the operator will make sure to double-check the spill detection alert.

Every image will be resized and segmented on board. When oil is detected, the system will gather all related information. The information will regard two major factors. The first factor, onboard cameras, will capture raw aerial images that provide information about spill size and locations. The second factor, UAV hardware will provide altitude, flight speed, flight path and GPS coordinates to help identify both the UAV and spill locations during data collection. Moreover, the triggered data will be sent to the ground station, where actions can be taken.

The current paper application developed with ML.NET contains several steps (Fig. 1):

- Load data Raw data is loaded into memory.
- Create a pipeline The pipeline contains the steps that transform data or train a machine learning algorithm. ML.NET offers different transformational steps, like one-hot encoding and several machine learning algorithms.
- Train a machine learning model When the pipeline is created, training can begin. This is done based on the Fit() method.
- Evaluate The evaluation of the model can be done at any point and supplementary decisions can be taken according to evaluations.
- Save When the model is trained, it is saved into a file. The resulting application is created based on one microservice which trains and evaluates the machine learning model, and the other microservice uses it.
- Load The created machine learning model can be loaded and applied for further predictions.

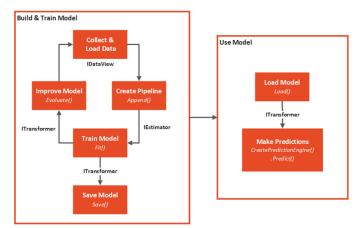


Fig. 1. Machine Learning Part Building Model Steps.

V. DETECTION METHOD AND RESULTS

The system is designed to capture pictures and video along pipelines that extend in or out of fields and through the trained model, the algorithm begins to analyze collected data either in real-time or after transmission to the ground station where it starts to analyze data.

The following factors are taken into consideration to detect possible leaks:

- A normal spill occurred.
- Areas of water color retreat were identified.
- Leaks in surrounding soil were detected by observing their color.
- A crude oil spill occurred.

UAVs also have the capability to detect anomalies along with pipeline networks normal category spills, such as construction or roadwork that might compromise pipeline integrity. If any unusual situations occur, namely leaks, explosions, attacks, or any other unusual events, they provide real-time video and alert notifications. In order to assist the teams to value different situations and provide clear information to emergency crews, the detection framework is depicted in Fig. 2.

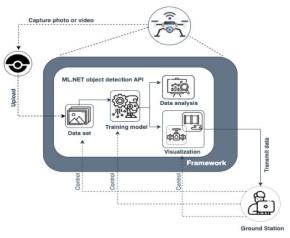


Fig. 2. Detection Framework.

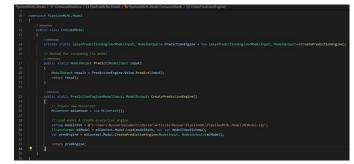


Fig. 3. ML.NET Machine Learning Model.

The training model of the proposed framework included a ML.NET machine learning model, as illustrated in Fig. 3. The operational model was implemented using ML.NET.

127 different scenarios were tested, namely, 1) normal spill for 40 images, 2) watercolor retreat areas for 50 images, 3) larks in surrounding soil for 20 images, 4) crude oil spill for 23 images. The previous mentioned factors were included in the study, as illustrated in Fig. 4.



Fig. 4. Leak Factors.

The probabilities of the studied leak factors based on 127 different images are displayed in Fig. 5. On the X axis are placed the studied situations, namely normal spill, watercolor retreat areas, leaks in surrounding soil and crude oil spill. On the Y axis are the true and false probabilities for every studied case, the values varying between 0 and 1. The rectangles represent the most frequent range of points belonging to every category. All the dots are probability values.

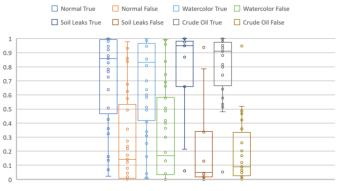


Fig. 5. Probability Variations based on Studied Leak Factors.

Situation	Probability values				
	True Positive	False Positive	False Negative	True Negative	
Normal spill	0.8777745	0.122255	0.233689	0.766311	
Watercolor retreat areas	0.858818	0.121182	0.265185	0.734815	
Leaks in surrounding soil	0.900071	0.099929	0.112232	0.887758	
Crude oil spill	0.847981	0.152019	0.266434	0.733566	

 TABLE II.
 CLASSIFICATION TABLE BASED ON THE FOUR STUDIED

 SITUATIONS
 STUDENS

The true positive, false positive, false negative and true negative values for all the analyzed cases are displayed in Table 2. The determined accuracies were 71.67% for normal spills, 70.88% for watercolor, 73.13% for soil leaks and 79.74% for crude oil spills.

According to the overall results, it was clear that in 99% of the cases, the triggered situation was a broken ship / pipe, while for 28 cases, the situation was good. The following table shows the probabilities for the four analyzed situations.

The highest certainty value was obtained for leaks in surrounding soil, namely 90%, followed by normal spills, with a probability of 87.77%. Close by were the water retreat areas with 85.88% and crude oil spill with 84.79%. The overall true positive rate in case of an oil spill was 87.11%, with a false positive value equal to 12.38%. The false negative value was determined to be 21.93% and true negative of 78.06%.

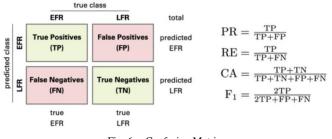


Fig. 6. Confusion Matrix.

Precision, recall, accuracy and F1-measure formulas as illustrated in Fig. 6. Precision (PR) indicates how accurate the proposed oil detection model is and it is equal to 87.55%. Recall (RE) computes how many actual positives are captured in the model and the value for it is equal to 79.88%. Accuracy (CA) is influenced by true negative values and it is equal to 82.80%. A better measure is represented by F1-measure which is a means to determine a balance between precision and recall. The value for it is equal to 83.54%.

VI. CONCLUSION

Oil pollution prevention and response in marine accidents consists of a series of steps and procedures. In this study, it was demonstrated how deep learning and artificial intelligence can be used to accomplish this goal.

The framework proposes a clearly useful method despite its condition being dependent on hypothetical parameters of any

given event (normal spill, watercolor retreat areas, leaks in surrounding soil, crude oil spills). 127 cases were analyzed and the results provide good outcomes. Dangerous situations have been correctly determined based on the precision, recall, accuracy and F1-measure values which have been computed, proving that the solution can be further used in real-case scenarios. The system proved that it filled the gap of oil dissolution detection.

VII. FUTURE WORK

The proposed system will be useful especially in waterways near populated areas. The reason is caused by the fact that densely populated settlements have narrow passageways, canals and straits, leading to extensive oil transportation. Accurate decisions and speed are imperative in such sensitive areas. For the responsible coastal authority, accident response management is crucial and the costs for cleaning oil spills need to be decreased.

Future work will include an oil spill system modeling which will help to integrate breakthroughs. The demand for oil will not decrease soon and the production of spill accidents will also endure. Models will be created to understand the emergence of oil spills, spatiotemporal dynamics and to enhance the response to mitigate such situations. Moreover, different datasets will be tested to prove the scalability of the currently proposed work.

REFERENCES

- Z. Jiao, G. Jia, and Y. Cai, "A New Approach to Oil Spill Detection that Combines Deep Learning with Unmanned Aerial Vehicles," Computers & Industrial Engineering, vol. 135, pp. 1300-1311, 2019.
- [2] L. E. Falqueto, J. A. S. Sa, R. L. Paes, and A. Passaro, "Oil Rig Recognition Using Convolutional Neural Network on Sentinel-1 SAR Images," IEEE Geoscience and Remote Sensing Letters, pp. 1–5, 2019.
- [3] A. Holstein, M. Kappas, P. Propastin, and T. Renchin, "Oil Spill Detection in the Kazakhstan Sector of the Caspian Sea with the Help of ENVISAT ASAR Data," Environmental Earth Sciences, vol. 77(198), pp.1-11, 2018.
- [4] T. De Kerf, J. Gladines, S. Sels, and S. Vanlanduit, "Oil Spill Detection Using Machine Learning and Infrared Images," Remote Sensing, vol. 12(24), 2020.
- [5] S. Bella, G. Belalem, A. Belbachir, and H. Benfriha, "HMDCS-UV: A Concept Study of Hybrid Monitoring, Detection and Cleaning System for Unmanned Vehicles," Journal of Intelligent and Robotic Systems, vol. 102(2), 2021.
- [6] A. Urbahs, and V. Zavtkevics, "Oil Spill Detection Using Multi Remote Piloted Aircraft for the Environmental Monitoring of Sea Aquatorium," Environmental and Climate Technologies, vol. 24(1), pp. 1-22, 2020.
- [7] K. Yetilmezsoy, B. Ozkaya, and M. Cakmakci, "Artificial Intelligence-Based Prediction Models for Environmental Engineering," Neural Network World, vol. 21(3), pp. 193-218, 2011.
- [8] L. Li, "The UAV Intelligent Inspection of Transmission Lines," Proceedings of the 2015 International Conference on Advances in Mechanical Engineering and Industrial Informatics, pp. 1542–1545, 2015.
- [9] S. Ren, K. He, R. Girshick, and J. Sun, "Faster R-CNN: Towards Real-Time Object Detection with Region Proposal Networks," IEEE Transactions on Pattern Analysis and Machine Intelligence, vol. 39(6), pp. 1137–1149, 2015.
- [10] V. Raimondi, L. Palombi, D. Lognoli, A. Masini, and E. Simeone, "Experimental Tests and Radiometric Calculations for the Feasibility of Fluorescence Lidar-Based Dis- crimination of Oil Spills from UAV," International Journal of Applied Earth Observation and Geoinformation, vol. 61, pp. 46–54, 2017.

- [11] A. Zeggada, F. Melgani, and Y. Bazi, "A Deep Learning Approach to UAV Image Multilabeling," IEEE Geoscience and Remote Sensing Letters, vol. 14(5), pp. 694–698, 2017.
- [12] C. Yuan, Y. Zhang, and Z. Liu, "A Survey on Technologies for Automatic Forest Fire Monitoring, Detection, and Fighting using Unmanned Aerial Vehicles and Remote Sensing Techniques," Canadian Journal of Forest Research, vol. 45(7), pp. 783–792, 2015.
- [13] J. R. Nelson, and T. H. Grubesic, "Oil Spill Modeling: Computational Tools, Analytical Frameworks, and Emerging Technologies," Progress in Physical Geography: Earth and Environment, vol. 43(1), pp. 129-143, 2018.
- [14] S. Abdikan, Ç. Bayık, and F. Balık Şanlı, "The Role of Sar Remote Sensing To Detect Oil Pollution And Emergency Intervention," Turkish Marine Research Foundation (TUDAV), pp. 157-175, 2018.
- [15] D. Aydın, and M. S. Solmaz, "Modeling of the Oil Spill in M/V Lady Tuna Accident and the Evaluation of the Response Operation in Simulated Condition with PISCES II," International Journal of Environment and Geoinformatics, vol. 6(2), pp. 213-224, 2019.
- [16] M. Kaschubsky, "Offshore Petroleum Security: Analysis of Offshore Security Threats, Target Attractiveness, and the International Legal Framework for the Protection and Security of Offshore Petroleum Installations," Australian National Centre for Ocean Resources and Security, Faculty of Law, University of Wollongong, 2011.
- [17] A. Johnston, K. O'Connor and Y. Rawal, "Al Basrah Oil Terminal. Basrah, Iraq," Office of the Special Inspector General for Iraq Reconstruction, pp. 5-7, 2007.

- [18] K. Khwedim, "Crude Oil Spillage and the Impact of Drilling Processes on the Soil at Rumaila Oil Field- Southern Iraq," Iraqi Journal of Science, vol. 57(2A), pp. 918-929, 2016.
- [19] A.-L. Balogun, S. T. Yekeen, B. Pradhan, and O. F. Althuwaynee, "Spatio-Temporal Analysis of Oil Spill Impact and Recovery Pattern of Coastal Vegetation and Wetland Using Multispectral Satellite Landsat 8-OLI Imagery and Machine Learning Models," Remote Sensing, vol. 12(7), pp. 1-25, 2020.
- [20] R. Li, Q. Chu, K. Zhao, and J. Piao, "Foggy Image–Sharpening Method with Multi-channel Polarization Information System," Advances in Mechanical Engineering, 11(3), 1-12, 2019.
- [21] P. Amir-Heidari, L. Arneborg, J. F. Lindgren, A. Lindhe, L. Rosen, M. Raie, L. Axell and I.-M. Hassellov, "A State-of-the-Art Model for Spatial and Stochastic Oil Spill Risk Assessment: A Case Study of Oil Spill from a Shipwreck," Environment International, vol. 126, pp. 309-320, 2019.
- [22] P. Keramea, K. Spanoudaki, G. Zodiatis, G. Gikas and G. Sylaios, "Oil Spill Modeling: A Critical Review on Current Trends, Perspectives, and Challenges," Journal of Marine Science and Engineering, vol. 9, no. 181, pp. 1-38, 2021.
- [23] P. D. Yapa, and F. Chen, "Behavior of Oil and Gas from Deepwater Blowouts," Journal of Hydraulic Engineering, vol. 130, no. 6, pp. 540– 553, 2004.
- [24] L. H. Sim, "Blowout and Spill Occurrence Model," Oregon State University: Corvallis, USA, 2013.