

Land use-transport interaction modeling: A review of the literature and future research directions

Ransford A. Acheampong

Department of Land Economy, University of Cambridge, UK. raa49@cam.ac.uk

Elisabete A. Silva

Department of Land Economy, University of Cambridge, UK. es424@cam.ac.uk

Abstract: The aim of this review paper is to provide comprehensive and up-to-date material for both researchers and practitioners interested in land-use-transport interaction (LUTI) modeling. The paper brings together some 60 years of published research on the subject. The review discusses the dominant theoretical and conceptual propositions underpinning research in the field and the existing operational LUTI modeling frameworks as well as the modeling methodologies that have been applied over the years. On the basis of these, the paper discusses the challenges, on-going progress and future research directions around the following thematic areas: 1) the challenges imposed by disaggregation—data availability, computation time, stochastic variation and output uncertainty; 2) the challenges of and progress in integrating activity-based travel demand models into LUTI models; 3) the quest for a satisfactory measure of accessibility; and 4) progress and challenges toward integrating the environment into LUTI models.

Keywords: Land-use, transportation, four-step model, activity-based approach, micro-simulation, stochasticity, uncertainty

Article history:

Received: May 9, 2014
Received in revised form:
September 30, 2014
Accepted: January 7, 2015
Available online: July 6, 2015

1 Introduction

Following the pioneering work of Hansen (1959) in Washington, DC, that established that trip and location decisions co-determine each other, the notion that land use and transportation interact with each other has been widely recognized and extensively studied. Over the past 60 years, considerable amount of cross-disciplinary research and professional collaborations have focused on understanding, integrating and predicting households' residential and job location choice, the associated daily activity-travel patterns as well as transport mode and route choice. These research efforts have culminated in the development of state-of-the-art operational LUTI models as decision support systems for assessing the

Copyright 2015 Ransford A. Acheampong & Elisabete A. Silva http://dx.doi.org/10.5198/jtlu.2015.806

ISSN: 1938-7849 | Licensed under the Creative Commons Attribution – Noncommercial License 3.0

impacts of land-use decisions on transportation and vice versa, as well as evaluating large-scale transportation investments.

The aim of this paper is to provide a comprehensive review of progress in LUTI research to date. Before proceeding, it is worth mentioning that a number of review papers have been published on the subject over the last decade (e.g., Badoe and Miller 2000, Timmermans 2003, Wegener 2004, Hunt, Kriger and Miller 2005, Chang 2006, Iacono, Levinson and El-Geneidy 2008, Silva and Wu 2012). These review papers focused on existing operational modeling frameworks, the challenges at the time, and the steps that were being taken to address them. This paper builds on the existing reviews. It begins with a discussion of the dominant theories that are being applied in LUTI research. This is followed with a discussion of the nature of the link between land use and transportation, both conceptually and from existing empirical research. Under section three, the two main travel-demand modeling approaches (i.e., the four-step approach and activity-based approach) are discussed highlighting their fundamental differences and similarities as well as their relative strengths and limitations. The penultimate section provides an overview of the state-of-the-art operational LUTI modeling frameworks, focusing on their structure, the modeling methodologies, and the geography of application of these models. On the basis of these, the current challenges, on-going progress, and areas needing further research are outlined and discussed.

2 The theoretical context

The field of LUTI research is eclectic, drawing on theoretical and conceptual propositions from a wide range of disciplines including economics, geography, psychology, and complexity science. On a more aggregate level of analysis, classical urban micro-economic theories of Alonso (1964), Ricardo (1821), Von Thunen (1826) and Wingo (1961), among others, provide the standard reference point to understanding the relationship between land use and transportation. Adopting a deterministic analytical approach and simplifying assumptions including monocentricity, spatial homogeneity and rationality, urban economic theory posits that transport cost, a function of travel distance, has profound impact on the location of activities and the overall optimum emergent structure of cities. Grounded in micro-economic theory, they enjoy sound theoretical basis and offer a robust framework for qualitative analysis of the relationship between location and transport (de la Barra 1989, Waddell 1997). However, as de la Barra (1989) notes, the applied fields of transportation and urban modeling have remained largely apart from urban economic theory due partly to the restrictions imposed by tradition of econometrics and the inability of such models to capture the richness of urban and regional geography.

Out of the quest for a practical approach to modeling LUTI emerged the gravity/spatial interaction (SI) approach in the 1960s. Popularized by Lowry (1964) in his model of the metropolis developed for the city of Pittsburgh, the SI approach came from the theory of social physics, grounded in the Newtonian concept of gravity and empirical analysis of human spatial interaction behavior. The basic Lowry gravity model states that the interaction between any two zones is proportional to the number of activities in each zone and inversely proportional to the friction impeding movement between them. Despite the simplicity and tractability of Lowry's gravity approach, it lacked any solid theoretical foundation (Berechman and Small 1988, Waddell 1997). Wilson (1970) drew on the concept of entropy maximization to provide a general theoretical framework for the SI approach. Entropy refers to the degree of disorder in a system, which in the context of LUTI modeling results from the relative location of workers, jobs and housing in the city (de la Barra 1989). Within the framework of entropy maximization, the amount of interaction between activity zones can be worked out as a doubly constrained, origin-constrained, destination-constrained, or an unconstrained matrix model.

From the 1970s onward, McFadden's (1973) Random Utility Theory (RUT) gained prominence in LUTI modeling. At the time, there was the need for a robust framework that could capture the com-

plex choice behavior dynamics involved in land-use and transport decisions at the individual level while overcoming the weak assumptions and misspecification errors inherent in aggregate spatial interaction and urban economic models. This led to the development of utility-based models in which choices between alternatives are predicted as a function of attributes of the alternatives, subject to probabilistic variations in the knowledge, perceptions, taste, preferences, and socio-economic characteristics inter alia of decision makers. The adoption of utility theory allowed for the development of new generation of models based on the study of disaggregate behavior (Iacono, Levinson and El-Geneidy 2008). Contrary to gravity-based models, utility-based models are able to effectively address locational characteristics using a bundle of locational attributes, with each element in the bundle reflecting a distinct feature of the location, and a random component representing the unobserved characteristics of a location (Chang 2006). Despite enjoying sound theoretical foundation, utility-based LUTI models have been criticized for their inability to explicitly capture the underlying decision processes and behavioral mechanisms that result in observed location-travel decisions (Ettema 1996, Fox 1995, Pinjari and Bhat 2011).

Classical utility theory also assumes rationality and perfect information in choice decisions. However, within the transportation and activity system, decision makers face conditions of uncertainty, for example, in choosing departure times, activities, destinations, transport modes and routes (Rasouli and Timmermans 2014a). On the basis of these limitations imposed by utility theory, current research has begun to draw on a number of theories focusing on decision making under uncertainty. Decision making under uncertainty is viewed as a choice between gambles or lotteries (Tversky 1975). Thus, in contrast to classic utility models, in decision making under uncertainty, the characterization of the choice alternatives is captured in terms of probability distributions; individuals therefore are not sure about the exact state of the choice alternative or about the outcome of their decisions (Rasouli and Timmermans 2014a). A survey through the literature shows three standard theories of decision making under conditions of uncertainty being applied to transportation research. These are expected utility theory (Bernoulli 1738, von Neumann and Morgenstern 1944, Savage 1954), prospect theory (Kahneman and Tversky 1979) and regret theory (Bell 1982, Fishburn 1989, Loomes and Sugden1987).

Expected utility theory (EUT) was formulated in the 18th century by Bernoulli (1738) and further developed by von Neumann and Morgenstern (1944) and Savage (1954) as a descriptive model of economic behavior. The foundational contribution of Bernoulli is linked to the so-called St. Petersburg paradox—the puzzle surrounding what price a reasonable person should be prepared to pay to enter a gamble, a game of infinite mathematical expectation, consisting of flipping a coin as many times as is necessary to obtain 'heads' for the first time. EUT states that the decision maker chooses between risky or uncertain prospects by comparing his or her expected utility values—the weighted sums obtained by adding the utility values of outcomes multiplied by their respective probabilities (Mongin 1997). Critical evaluation of the limitations of EUT and efforts devoted toward developing alternatives to EUT can be found in Starmer (2000) and Kahneman and Tversky (1979).

On the basis of several classes of choice problems associated with EUT as a valid descriptive theory of human choice behavior, Kahneman and Tversky (1979) formulated the prospect theory (PT). The key principle underpinning the theory is that decisions are made based on the potential value of loss and gains rather than the final outcomes. These losses and gains are evaluated using heuristics. Proponents posit a two-stage decision-making process. The first stage involves the use of various decisions to frame possible outcomes in terms of gains and losses, relative to some neutral reference point, while the second stage involves evaluation of the outcomes of each alternative according to some value function and transforms objective probabilities into subjective probabilities (Rasouli and Timmermans 2014a).

An extension to PT is heuristic decision/bounded rationality theory (Simon 1957, 2000, Tversky 1969). Taking their roots from social psychology and behavioral economics, proponents argue that deci-

sions are made on subsets of factors, affected by perpetual cognitive biases, uncertainty and information asymmetry, and do not necessarily result in optimal choices (Payne, Bettman and Johnson 1993, Innocenti, Lattarulo and Pazienza 2013, Zhu and Timmermans 2010). Leong and Hensher (2012) in their review, identified four types of heuristics strategies employed by individuals in their choice behavior: satisficing, lexicography, elimination-by-aspects, and majority of confirming dimensions. Few research studies in the area of transportation and location choice have, however, applied these heuristic strategies in understanding choice behavior (e.g., Arentze et al. 2000, Foerster 1979, Innocenti, Lattarulo and Pzienza 2013, Recker and Golob 1979, Young 1984, Zhu and Timmermans 2010). This perhaps, is due to the difficulty in operationalizing the principles of heuristics compared to utility maximization theory.

Regret theory (RT) is attributed to seminal works of Bell (1982), Fishburn (1989) and Loomes and Sugden (1982, 1987). The theory is grounded in "the notion that individuals' utility of choosing an alternative is not only based on the anticipated payoff of each individual choice alternative across different states of the world, but also on anticipated payoff of the other alternative" (Rasouli and Timmermans 2014a, p8). Thus, RT focuses on the opportunity loss in decision making—the difference between actual payoff and the payoff that would have been obtained if a different course of action had been chosen.

Another relevant behaviorally focused theory from the psychology literature is theory of planned behavior (TPB) proposed by Ajzen (1985, 1987). The central claim of TPB is that intentions are the motivational factors that influence behavior and that behavior in turn can be predicted with high accuracy from attitudes toward the behavior, subjective norms, and perceived behavioral control (Ajzen 1991). Proponents further posit that these components of behavior are determined by behavioral beliefs, normative beliefs and control beliefs, and that changes in these beliefs should lead to behavior change (Heath and Gifford 2002). The most recent land-use and transport-related research that has adopted TBP includes the works of Bamberg, Ajzen, and Schmidt (2003), De Bruijn et al. (2009), Haustein and Hunecke (2007) and Heath and Gifford (2002).

An equally important theoretical tradition relevant for LUTI modeling is the time-geography paradigm attributed to the original work of Hagerstrand (1970) and Chapin (1974). The time-geography paradigm posits that spatial interaction occurs within a framework of spatio-temporal constraints, which necessitates trading of time for space (Miller and Bridwell 2009 Peters, Kloppenburg, and Wyatt 2010). Conceptually, time-geography theory uses a space-time prism to analyze the envelope of possibilities open to an individual, subject to a number of spatio-temporal constraints. Crease and Reichenbacher (2013) and Miller (2005) identified three main spatio-temporal constraints of spatial interaction namely: capability constraints, the ability or otherwise of an individual to overcome space in time; coupling constraints, arising from the need to undertake certain activities with other people for given durations; and authority constraints, resulting from common social, political, cultural and legal rules as well as exclusionary mechanisms that restricts an individual's physical presence at a location. Although Hagertrand's time-geography paradigm is conceptually simple, modeling activity-travel behavior using the framework in practice is difficult and complex (Ben-Akiva and Bowman 1998, McNally 2000).

Complexity theory and general systems theory (von Bertalanffy 1950, Boulding 1956, Forrester 1993) have also gained recognition in the field of urban and regional planning in general and LUTI modeling in particular. As a contemporary embodiment of general systems theory (Batty 2007), complexity theory provides the framework to think about cities as complex adaptive systems with several interacting components that manifest perpetual disequilibrium (Albeverio 2008, Batty 2007, Christensen 1999). Applied in the context of LUTI modeling, complexity theory can provide a robust framework to study the path-dependent and emergent behavioral outcomes of urban actors as well as the dynamic feedback relationship between the land-use and transportation systems. On-going efforts to develop computer simulation models, including agent-based approaches to capture complex interactions of

linked responses that lead to a co-evolution of urban structure with transportation infrastructure are grounded in systems and complexity theory (Albeverio, 2008, Batty 2007, Samet 2013).

In sum, research over the past six decades has drawn on a number of theories that can be applied either at an aggregate or disaggregate level of understanding decision-making behavior. Figure 1 provides a summary of the link between the levels of (dis)aggregation at which these theories are meant to be applied, and the varying degrees of complexity involved in operationalizing them. Urban economics theory and entropy-based gravity models allow for macro-level analysis using simple and tractable mathematical models and therefore impose relatively low and moderate levels of complexity in operational modeling respectively.

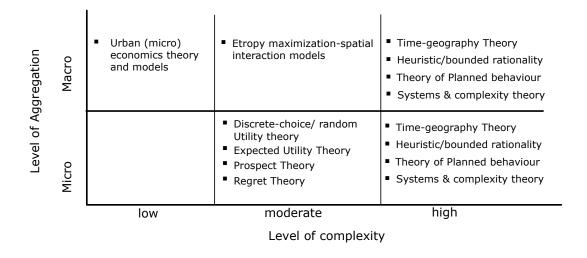


Figure 1: Level of aggregation and degree of complexity involved in operationalizing theories

Classical utility theory and theories of decision making under uncertainty both focus on the micro/individual level of analysis. These theories are operationalized using mathematical formulations of mainly logistic regression models that vary in their complexity but are reasonably parsimonious and tractable. The last family of theories—the time geography paradigm, the social psychological theories, and complexity theory—is applied at both the macro and micro levels of analysis, but requires relatively highly complex formulations in operationalization. The time-geography paradigm for example, imposes a high level of complexity and combinatorial challenges. Heuristic/bounded rationality theory and the theory of planned behavior are social cognitive models that can be operationalized but with very abstract and subjective psychological constructs using complex statistical methods such as structural equation modeling.

3 The land-use-transport nexus: A complex two-way dynamic process

A number of conceptual propositions have contributed to understanding the nature of the link between land-use and transportation. The 'land-use transport feedback cycle' (Wegener 2004) offers one of the simple, yet insightful, frameworks for conceptualizing the complex two-way dynamic link between the land-use system and transportation system. According to this framework, the distribution of land use determines the location of activities. The need for interaction arises as a consequence of the spatial separation between land-use activities. The transport system creates opportunities for interaction or mobility, which can be measured as accessibility. The distribution of accessibility in space, over time,

co-determines location decisions and so results in changes in the land-use system.

In addition to the land-use transport feedback cycle, the 'Brotchie triangle' (Brotchie 1984) has been useful in conceptualizing the land-use-transport symbioses. The framework shows the relationship between spatial structure/dispersal (e.g., degree of decentralization of working places) and spatial interaction as some measure of total travel (e.g. average trip length or travel time). Thus, the 'Brotchie triangle' represents the universe of possible constellations of spatial interaction and spatial structure (Lundqvist 2003). It allows various hypothetical combinations of spatial structure and their mobility implications, starting from a monocentric structure in which there is zero dispersion of jobs, to highly decentralized urban structures in which all jobs are as dispersed as population.

Despite the recognition that land use interacts with transportation, at least at the conceptual level, the mechanisms through which the systems impact each other have been difficult to isolate and measure empirically. This is because of the complex interaction among several forces of physical, socio-demographic, economic and policy changes underlying the observed structure of the land-use and transport systems (Lundqvist 2003, Wegener 2004). The term land use, for example, encapsulates a variety of subsystems such as residence, workplace, and physical infrastructure as well as the outcome of complex urban market process (Mackett 1993). Consequently, the underlying processes of change in the overall urban environment is difficult to track and much more complex to disentangle in both space and time.

Furthermore, there appears to be little consensus in the literature on the causal mechanisms by which urban form influences travel and vice versa. Some studies have concluded that urban structural variables (i.e., density, diversity, design, destination accessibility, and distance to transit) have statistically significant influence on travel behavior (e.g., Aditjandra, Mulley and Nelson 2013, Grunfelder and Nielsen 2012, Gim 2013, Handy, Cao and Mokhtarian 2005, Meurs and Haaijer 2001, Næss 2013). Other studies have, however, reported a marginal or weak causal link between commuting behavior and urban form (e.g. Cevero and Landis 1997, Chowdhury, Scott and Kanaroglou 2013, Nelson and Sanchez 1997). Despite the on-going intellectual debate, the fundamental principle that land use impacts transport and vice versa is acknowledged by many scholars and supported by empirical findings from different contexts.

The rest of this section discusses the key components that have constituted the focus of LUTI research and operational model development based on a conceptual framework shown in Figure 2. This is followed by a brief discussion of the pertinent issues under each of the components.

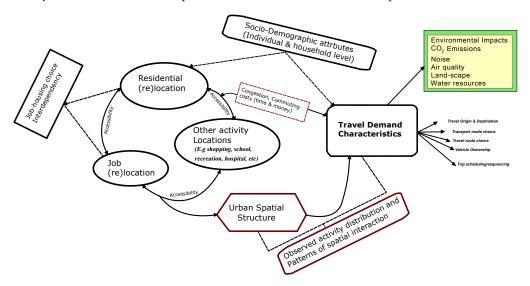


Figure 2: A conceptual model showing the components the land-use-transport system

3.1 The land-use component: Residential-job location choice interdependencies

The land-use component comprises all activity locations—residential, employment, and ancillary activities such as shopping, schools, and recreation. A key focus area of LUTI research has been to understand long-term choice behavior of households with regard to housing (re)location and job (re)location and the interdependency between them. Residential location is considered a long-term choice that directly impacts spatial structure and defines the set of activity-travel environment attributes available to a household or individual (Pinjari and Bhat 2011). Combined with employment location, the two location choice sets provide the spatial anchor to understanding commuting possibilities as well as the commuting implications of urban spatial structure over time (Yang and Ferreira 2008).

According to classical utility maximization theory, people will select the most accessible residential locations to their workplaces to minimize commute costs, all things being equal. Grounded in monocentric urban economic models, access-space-trade-off models assume that workplace choice is predetermined or exogenous to residential location choice (Waddell 1993, Waddell et. al 2007). The residential location component of a number of operational LUTI models is based on the classical exogenous workplace assumption (e.g., DRAM/EMPAL, CATLAS METROSIM, TRANUS, MEPLAN, and UrbanSim). These models, with the exception of UrbanSim, also assume only one-worker households in their analysis (Waddell et al. 2007).

Residential (re)location choice is influenced by several factors. These include housing type, traffic noise levels, municipal taxes or rent levels (Hunt 2010), transport times and costs, density of development, access to high-quality schools and developments in small towns/rural areas (Pagliara, Preston and Kim 2010). Other factors identified in the literature are the degree of commercial or mixed land uses in an area, incomes, neighborhood composition (Pinjari and Bhat 2011), social networks (Tilahun and Levinson 2013) and the evolution of household membership and family structures over time (Habib, Miller, and Mans 2011, Lee and Waddell 2010).

More recent empirical works (e.g., Boschmann 2011, Habib, Miller, and Mans 2001, Kim, Pagliara and Preston 2005, Pinjari and Bhat 2011, Tilahun and Levinson 2013, Waddell et al. 2007, Yang, Zheng and Zhu, 2013) have, however, established that initial residential and job location choices as well as subsequent housing and job mobility decisions are jointly determined. Existing and new operational models will need to incorporate this newly emerging empirical evidence to realistically model housing and job location choice and for improved travel demand forecasting. Adopting a joint approach, however, presents the challenge of multi-dimensionality—a difficult analytical problem of modeling interdependence due to the many possible choice sets (Waddell et al. 2007). Besides using joint logit or sequential ordering methods, a novel latent structure approach has been adopted by Waddell and colleagues (2007) to address the dimensionality problem associated with modeling job-housing location choice interdependency without imposing a structure on the decision process a priori.

Further research is also needed in different contexts to better understand the effects of life-course events and changes in individual and household circumstances on job-housing location choice, the influence of households' most recent residence on evaluating future location choice as well as the job-housing location choice interdependence among multiple worker households (Lee and Waddell 2010, Waddell et al. 2007).

3.2 The transport component: Modeling approaches and limitations

The transport component of LUTI models, as shown in Figure 2, focuses on understanding travel behavior as a basis for predicting and managing travel demand. The key issues of concern, therefore, include trip origin and destination, transport mode choice, vehicle ownership, and trip scheduling/

sequencing behavior. As shown in the conceptual framework, these attributes of travel demand are influenced by spatial structure as well as socio-demographic factors. Travel behavior and the associated transport infrastructure in turn poses environmental impacts through greenhouse gas emission, noise generation, and effects on air quality, landscape, and water resources.

Two main approaches to modeling travel demand can be found in the literature. These are the four-step, trip-based travel demand modeling approach and the activity-based modeling approach. The key features, strengths and limitations of these two approaches are discussed in the sections that follow.

3.2.1 The four-step transport demand model

Gaining prominence from the 1950s, the four-step travel demand model (FSM) has become the traditional tool for forecasting demand and evaluating performance of transportation systems and large-scale transport infrastructure projects (McNally 2000). The typical FSM consists of four distinct steps of trip generation, trip distribution, modal split, and route assignment. Each step is intended to capture intuitively reasonable questions relating to: how many travel movements are made, where they will go, by what mode the travel will be carried out, and what route will be taken based on aggregate cross-sectional data (Bates 2000). Travel is modeled using trips as the unit of analysis based on origin-destination (O-D) survey. The spatial unit within which trips occur is represented as a number of aggregate traffic analysis zones (TAZ) defined based on socio-economic, demographic, and land-use characteristics (Bhat and Koppelman 1999, Fox 1995, Martinez, Viegas and Silva 2007).

Trip generation measures the frequency of trips based on trip ends of production and attraction to estimate the propensity and magnitude of travel. At the trip distribution stage, trip productions are distributed to match the trip attractions and to reflect underlying travel impedance (i.e. time/cost), yielding trip tables of person-trip demands. The relative proportions of trips made by alternative modes are factored into the model at the stage of modal split. At the final stage, assignment/route choice, modal trip tables are assigned to mode-specific networks. Generally, three different trip purposes: home-based work trips, home-based non-work trips, and non-home-based trips are defined in the model (McNally 2000).

The dominance of the conventional FSM in producing aggregate forecasts as part of the transport planning process to date derives from its logical appeal simplicity and tractability (Bates 2000, Davidson et al. 2007). A fundamental conceptual problem with this approach, however, is its reliance on trips as the unit of analysis. As a trip-based approach, the FSM ignores the fact that travel is a derived demand; the motivation for the trips are, therefore, not explicitly modeled (Pinjari and Bhat 2011, Malayath and Verma 2013, McNally 2000). Given that different trip purposes are modeled separately, the scheduling and spatio-temporal interrelationships between all trips and activities comprising the individual's activity-travel pattern are not considered by the FSM (Dong et al. 2006, McNally 2000). Aggregate zonal analysis also implies that the effects of socio-demographic attributes of households and individuals as well as the behavioral complexities in travel captured in the FSM is limited (Martinez, Viegas and Silva 2007, Silva 2009). This limits the ability of the approach to evaluate demand management policies and travel impacts of long-term socio-demographic shifts (Bhat and Koppelman 1999, Fox 1995, Pinjari and Bhat 2011).

3.2.2 Activity-based modeling approach

The activity-based approach (ABA) gained momentum around the 1990s with the promise of delivering a behaviorally-oriented alternative to the FSM. The conceptual underpinnings of this approach integrate aspects of the time-geography paradigm and human activity system analysis, as well as economic theory of consumer choice (i.e. utility maximization).

The fundamental tenet of ABA is that travel is a derived demand; the need to travel is derived from people's desire to pursue in various activities, which are interrelated (McNally and Rindt 2007). The key areas of investigation in this approach, therefore, include the demand for activity participation, the spatio-temporal constraints within which activity-travel behavior occurs, the complex interpersonal dynamics resulting from the interaction among household members and social networks, and activity scheduling and trip-chaining behavior in time and space (Ettema 1996, Bhat and Koppelman 1999, Kitamura 1988, Pinjari and Bhat 2011).

Early activity-based models adopt a "tour-based" representation of trips. This refers to a closed chain of trips starting and ending at a base location to capture the interdependency of choice attributes (i.e., time, destination, and mode) among trips of the same tour (Davidson et al. 2007). More recently, emphasis has shifted to activity scheduling and trip chaining behavior of households. Activity scheduling attempts to capture the processes by which individuals implement an interrelated set of activity decisions interactively with others during a defined time cycle (Axhausen and Gärling 1992, Ettema 1996). Whereas a trip-based approach is satisfied with models that generate trips, ABA focuses on what generated the activities that in turn generated the trips through analysis of observed daily or multi-day patterns of behavior (McNally 2000, Dong et al. 2006, Lin, Lo and Chen 2009).

Contrary to the FSM, few activity-based models include route choice; activity-based models generate time-dependent O-D matrices, and if predictions of traffic flows are needed, these matrices serve as input to conventional route assignment algorithms (Rasouli and Timmermans 2014a). The data requirements, model outputs, and fundamental principles of modeling travel demand using the FMS and/or ABA are not entirely different (Recker 2001). However, the distinguishing feature of ABA relates to the "integrity, allowance for complex dependencies, higher resolution and time as a coherent framework" (Rasouli and Timmermans 2014b, p34).

The activity-based paradigm has proven to pose serious impediment to the development of application models despite its conceptual clarity and purported unmatched potential for providing better understanding and prediction of travel behavior (Recker 2001). The approach is criticized for its lack of sound theoretical and rigorously structured methodological foundations (McNally and Rindt 2007). Given that activity-travel decision processes have infinite feasible outcomes of many dimensions, modelers are presented with a fundamental combinatorial challenge (Ben-Akiva and Bowman 1998, Rasouli and Timmermans 2014b) and several others problems related to the process of activity scheduling such as how utilities or priorities are assigned to activities and which heuristics and decision rules are used (Axhausen and Gärling 1992). Despite these challenges and limitations, several activity-based application models have been developed by the academic community and metropolitan planning organizations. A classification of existing application models based on modeling techniques adopted is presented in Table 1.

All activity-based models are disaggregate. As shown in Table 1, two main disaggregate modeling approaches, utility-based-econometric approach and micro-simulation, have been adopted in existing application models. Utility-based econometric models are systems of equations that capture relationships between individual-level socio-demographics and activity-travel environment to predict probabilities of decision outcomes (Ben-Akiva and Bowman 1988). Grounded in discrete choice and random utility theory, these models rely on multinomial logit and nested logit probability formulations. These systems achieve the needed simplification of the combinatorial problem by aggregating alternatives and subdividing the decision outcomes (Ben-Akiva and Bowman 1998).

Utility Maximization-based models	Micro-Simulation models	Other
Atlanta ARC (PB, Bowman and	ALBATROSS (Arentze et al.	HAPP (Recker 1995)—
` ′	2000, Arentze and Timmer-	based on operations research
Bradley 2006)	mans 2004)	approach
CEMDAP (Bhat et al. 2004)	AMOS (Pendyala et al. 1997)	
CEMUS (Eluru et al. 2008)	CARLA (Clarke, 1986)	
Columbus MORPC (PB Consult	IIATC (I 1 1002)	
2005)	HATS (Jones et al. 1983)	
FALKOS (P. 1.1. 1.2005)	LUTDMM (Xu, Taylor and	
FAMOS (Pendyala et al. 2005)	Hamnett, 2005)	
New York NYMTC (Vovsha and	MATSIM (Balmer, Meister	
Chiao 2008)	and Nagel, 2008)	
Portland METRO (Bowman 1998)	STARCHILD (Recker, Mc-	
	nally and Root 1986)	
SACSIM (Bradley, Bowman and	SCHEDULER (Gärling et al.	
Griesenbeck 2009)	1989)	
SFCTA (Outwater and Charlton	SMASH (Ettema, Borgers and	
2008)	Timmermans,1996)	
Sacramento SACOG- DaySim (Bow-	TASHA (Miller & Roorda,	
man and Bradley 2005)	2003)	
	TRANSIMS (Smith et al.	
	1995, Nagel and Rickert	
	2001)	

Table 1: Activity-based travel modeling: Applications and modeling techniques

The period after the mid-1980s witnessed a growing application of micro-simulation approaches in transportation and land-use research. The concept of micro-simulation is one in which the aggregate behavior of a system is explicitly simulated over time as the sum of the actions and interactions of the disaggregate behavioral units within the system (Iacono, Levinson and El-Geneidy 2008, Miller and Savini 1998). While both micro-simulation and utility-based methods tend to be disaggregate models, the main advantage of the former over the latter is that it allows one to model the increasing heterogeneity of the urban lifestyle, new tendencies in mobility behavior as well as environmental impacts of land-use and transport policies at the necessary spatial resolution (Hunt et al. 2008, Wagner and Wegener 2007). Micro-simulation models also derive their strength from their dynamic nature, which makes it possible to trace model components (e.g., individuals, households, jobs, and dwellings) over time to observe the modeled processes of change at a level of detail that is not possible in other types of models (Pagliara and Wilson 2010).

Most activity-based travel demand models including CARLA, STARCHILD, SCHEDULER, TASHA, AMOS and ALBATROSS are hybrid micro-simulation systems that combine a rule-based computational process approach with recent paradigms of agent-based modeling (ABM) to mimic how individuals build and execute activity-travel schedules. Rule-based computational process models are computer simulation programs that use a set of rules (e.g., choice heuristics) in the form of condition-action (if-then) pairs to specify how a task, such as household activity-travel sequencing is carried out (Ben-Akiva and Bowman 1998). AMOS, for example, simulates the scheduling and adaptation of schedules and resulting travel behavior of individuals and households using 'satisficing' rule as a guiding principle.

ABM, another disaggregate approach, is a bottom-up computational method that allows for the creation, analysis and experimentation with models composed of autonomous agents that interact with each other and their environment locally (Gilbert 2008, Railsback and Grimm 2011, Railsback, Lytinin and Jackson 2006, Wu and Silva 2010). ABM as a modeling technique allows for a natural description of a complex system in a flexible and robust manner so as to capture emergent phenomenon (Batty 2001, Bonabeau 2002, Castle and Crooks 2006, Wu and Silva 2010, Silva 2011). While the use of behavioral rules is similar to other disaggregate simulation techniques, ABM approach allows the agents (e.g., household members) to learn, modify, and improve their interactions with their environment (Batty 2007, Pinjari and Bhat 2010, Jin and White 2012, Silva 2011). TRANSIMS, for example, uses agent-based modeling and cellular automata (CA) techniques. CA are objects associated with areal units or cells; they follow simple stimulus-response rules to change or not to change their state based on the state of neighboring cells (Batty 2007, Silva 2011). In the CA-based TRANSIMS model, the transportation network is divided into a finite number of cells, approximately the length of a vehicle. At each time step of the simulation, each cell is examined for a vehicle occupant; vehicles can only move to unoccupied cells according to a simple set of rules. The CA approach in TRANSIMS allows one to simulate large numbers of vehicles and to maintain fast execution speed (Smith et al. 1995).

There are a number of constraints imposed by micro-simulation-based models. In addition to the large input data requirements, such models are slow to execute and require several running times, outputs between runs are also subject to significant stochastic variation and uncertainty (Krishnamurthy and Kockelman 2003, Nguyen-Luong 2008, Wagner and Wegener 2007). Stochasticity implies that model outputs after each run or iteration lack any predictable order. Micro-simulation often uses Monte Carlo simulation methods where random numbers are used in the process of deciding which of the available alternatives the decision maker will choose, given the calculated probabilities; model results are thus different if the model is rerun with different random numbers (Feldman et al. 2010). Over the years, innovative methodologies have been developed and applied to handle these challenges in existing operational models. These are discussed later under section 5.

As shown in table 1, the household activity pattern problem (HAPP) adopts a rather different modeling technique, which has had less application in transport and land-use research. The mathematical programming approach adopted draws inspiration from operations research, which involves the application of advanced analytical methods to arrive at optimal or near-optimal solutions to complex decision-making problems. The HAPP model is constructed as a mixed integer mathematical program to address the optimization of the interrelated paths through the time/space continuum of a series of household members with a prescribed activity agenda and a stable of vehicles and ridesharing options available (Recker 1995).

Despite the growing number of activity-based travel demand models, their adoption and use in practice, either independently or as transportation sub-models in existing operational LUTI modeling frameworks, has rather been slow (Rasouli and Timmermans 2014b, Recker 2001). Instead, as will be discussed in the immediately following section on integrated land-use and transport models (Section 4), the transportation sub-models of most of the existing operational LUTI models adopt the four-step approach.

4 Overview of current operational LUTI models

Over the past six decades, several LUTI models have been developed, calibrated, and applied in policy analysis at different spatial scales. As shown in Figure 3, most operational LUTI models have three main sub-model components, namely land use, socio-demographic, and transportation. These sub-models are either fully integrated or loosely coupled with each other to provide input-output linkages during

model execution.

The land-use sub-model often contains important information on the urban land market, including residential and employment space ratio, land values, dwelling and occupancy types, land-use mix, housing vacancy, demolition and redevelopment. Most of the existing models (e.g., IMREL, KIM, MEPLAN, TRESIS, METROSIM, MUSSA, PECAS, RURBAN, TLUMIP, TRANUS, DELTA and URBANSIM) have detailed urban land and housing market sub-models.

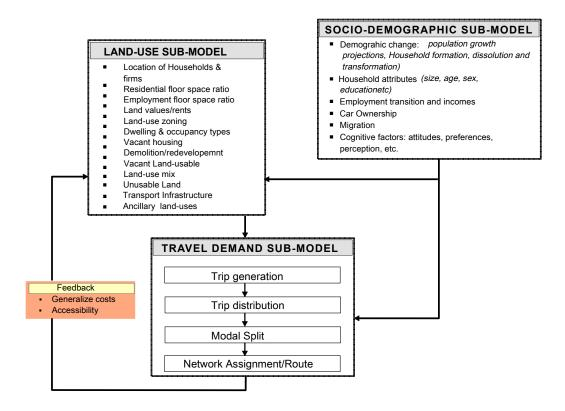


Figure 3: Generalized structure of an operational LUTI model

The socio-demographic sub-model contains important socioeconomic variables that mediate households' location choice and travel behavior. Different model platforms have varying levels of detail they capture in terms of socio-demographic factors and processes. DELTA-START (Simmonds and Still 1999 Simmonds 2001) and UrbanSim (Waddell 2000), for example, have detailed demographic transition sub-models that capture the dynamics of household formation, dissolutions, and transformations as well as an employment transition model that simulates the creation and removal of jobs. At the household level, the demographic sub-models of most LUTI modeling frameworks often divide households into segments of similar socioeconomic groups. LILT (Mackett 1983, 1990, 1991), MUSSA–ESTRAUS (Martinez 1992, 1996) and RAMBLAS (Veldhuisen, Timmermans, and Kapoen, 2000) are based on 3, 13, and 24 different population segments respectively. Some operational models—DELTA-START and IRPUD (Wegener 1982, 1996, 2004) capture migration processes as part of their socio-demographic sub-models.

There have been calls to combine revealed preference data with stated preference data in most utility-based LUTI models in order to avoid biases in selecting appropriate variables and generating choice sets associated with the former (Wardman 1988, Chang 2006). In TRESIS—the Transportation

and Environment Strategy Impact Simulator—developed by Hensher and Ton (2002), for example, the behavioral system of choice models for individuals and households is based on a mixture of revealed and stated preference data.

The transportation sub-model of most of the existing operational LUTI models, particularly the spatial interaction-based and utility-based ones, adopt the four-step approach. As shown in Figure 3, the land-use sub-model is dynamically coupled with the transportation sub-model containing a network assignment component. The extent and capacity of networks in the transportation sub-models for most models is held fixed or treated as a policy variable and, therefore, does not allow for evolutionary dynamics in transport networks (Iacono, Levinson, and El-Geneidy 2008). Generalized transport costs, manifested by congested networks, travel times, and distance are fed into the calculation of accessibility indexes, which in turn provide a dynamic feedback input into the land-use system.

The development of operational LUTI models has undergone waves of modeling techniques. It is worth mentioning that the transition from one approach to the other does not necessarily result in a complete abonnement of the previous approaches. Rather, new modeling paradigms have combined lessons from the past with emerging theoretical and empirical insights, with the goal of overcoming the limitations of their predecessors. Table 2 shows a classification of exiting operational frameworks according to modeling techniques; each column reflects the dominant theoretical and methodological persuasion of the model developers.

As shown in Table 2, three main modeling methodologies have been applied in the development of existing operational models. Early LUTI models were aggregate spatial interaction-based, drawing on the gravity analogy with entropy maximization as the underlying theory. In nearly all spatial interaction-based models, space is treated as discrete systems of aggregate zones; the zone systems afford the advantage of linking models with available data more easily and developing more mathematically tractable models (Pagliara and Wilson 2010).

Table 2:	Operational	LUTI	models and	modeling	techniques

Aggregate spatial interaction- based models	Aggregate utility-based models	Micro-simulation models	Other
		3777	MARS
ITLUP : DRAM, EMPAL, ME-	BASS / CUF Model	ABSOLUTE (Arentze	(Pfaffenbichler 2011,
TROPILUS (Putman 198, 1991,	(Landis 1994, Landis and	Timmermans, 2000,	Mayerthaler et al.
1998)	Zhang 1998)	2004)	2009)— systems
			dynamics-based
KIM (Kim 1989, Rho and Kim	CATLAS, METROSIM (Anas	ILUTE	
1989)	1983 1984 1994)	(Miller and Savini, 1998,	
1707)		Miller et.al 2011)	
Leeds Integrated Land-Use model	DELTA-START (Simmonds	ILUMASS	
(Mackett 1983, 1990,1991)	and Still 1999, Simmonds	(Moeckel, Schürmann	
(iviackett 1703, 1770,1771)	2001)	and Wegener 2002)	-
	IMREL	PECAS	
Lowry-Garin model (Lowry 1964)	(Anderstig and Mattsson 1991 1998)	(Hunt et al. 2008)	
MEPLAN	IRPUD	RAMBLAS	
(Echenique, Crowther and Lind-		(Veldhuisen, Timmer-	
say 1969, Echenique et al.1990)	(Wegener1982, 1996, 2004)	mans and Kapoen 2000)	
STASA (Haag 1990)	MUSSA -ESTRAUS (Martinez	SIMPOP(Bura et al.	
	1992 1996)	1996, Sanders et al.	
	1772 1770)	1997)	
The Projective Land Use Model	RURBAN	TRESIS (Hensher and	
(Goldner, Rosenthall and Mer-	(Miyamoto and Udomsri 1996,	Ton 2002)	
edith1972)	Miyamoto et al 2007)		
Time Oriented Metropolitan Model (Crecine1964)	Uplan(Johnston,Shabazian and	UrbanSim	
	Gao 2003)	(Waddell 2000, 2002,	
	- '	Waddell et al. 2003)	_
TRANUS			
(de la Barra 1989, Donnelly and			
Upton 1998)			

The need to capture complex individual behavioral dynamics and to overcome the weak assumptions and misspecification errors inherent in aggregate spatial interaction models have culminated in the adoption of aggregate utility-based and micro-simulation methods—discussed under section 3.2.2—in LUTI modeling.

The metropolitan activity relocation simulator (MARS) adopts a somewhat different modeling approach. The model uses a systems dynamics approach in which a set of qualitative and quantitative tools are used to describe and analyze the dynamic feedback relationships between the land-use and transport systems and the underlying behavior (Pfaffenbichler 2011).

Besides modeling approaches, the geography of application of the existing models is worth discussing. That is the spatial contexts in which models have originated or which models have been calibrated with data. Out of the 28 models reviewed, nine have originated from the United States (i.e., BASS/CUF, CATLAS, METROSIM, UrbanSim, Uplan, Lowry-Garin model, TOMM, Irvine simulation models, and TLUMIP). To the knowledge of the authors, three of the models have been applied in the Asian

context: LILT and RURBAN in Japan, and MARS in Chiang Mai, Hanoi, and Ubon Ratchathani. Moreover, three of the models (LILT, MEPLAN, and DELTA-START) have come from the United Kingdom. IRPUD, MEPLAN, and ILUMASS have been applied in the Dortmund region in Germany, while RAMBLAS and TRANUS have been applied in the Eindhoven region in the Netherlands and Curacao, La Victoria and Caracas in Venezuela, respectively. TRESIS has been used to investigate strategic-level policy initiatives for Sydney, Melbourne, Adelaide, Brisbane, Perth, and Canberra in Australia. Few of the existing models (i.e., LILT, ITLUP, MEPLAN, MARS and URBANSIM) have had large-scale international applications. ITLUP, a computer software for forecasting metropolitan spatial patterns of residential location and transportation, for example, has been calibrated for over 40 regions across the world. To the knowledge of the authors, not one of the existing LUTI models as of now has either been developed in or calibrated with data from any African city.

5 Discussion of the challenges, progress and future research directions

5.1 The challenges with disaggregation

A number of technical and practical challenges are imposed by disaggregate modeling approaches such as micro-simulation. First, micro-simulation-based disaggregate models increase considerably the demand for high-quality data, making model development and calibration very difficult tasks (Iacono, Levinson, and El-Geneidy 2008). Detailed data on activity participation and mobility patterns at the individual level, required in activity-based models, for example, are not readily available from national census, and are therefore expensive and time consuming to be conducted independently. Despite the unique opportunity presented by sensor technology such as GPS in mobile phones in allowing one to directly monitor travel, their use raises a number of privacy concerns and could meet opposition from civil society groups (Wegener 2011).

Another challenge emphasized in the literature is the long execution time involved in running disaggregate models as well as stochastic variation in model outputs for smaller samples and large numbers of choice alternatives (Harris 2001, Nguyen-Luong 2008, Veldhuisen et al. 2000, Waddell 2011, Wagner and Wegener 2007). This makes it difficult to examine a large number of scenarios required for the composition of integrated strategies or policy packages (Wegener 2011, Waddell 2011).

Besides the huge data requirement and stochastic variation, disaggregate models are fraught with uncertainties with respect to model outputs. Uncertainties about model outputs can result from model misspecification, imperfect input information, and innate randomness in events and behaviors that are being modeled (Krishnamurthy and Kockelman 2003, Poole and Raftery 2000). Krishnamurthy and Kockelman (2003) examined the propagation of uncertainty in outputs of DRAM-EMPAL in Austin, Texas. Their study found that over a 20-year prediction period, uncertainty levels due solely to input and parameter estimation errors were on the order of 38 percent for total regional peak-period vehicle miles travel, 45 percent for peak-period flows, and 50 percent and 37 percent for residential and employment densities, respectively. Such substantial variation in model results can be problematic especially when used to make a critical cost-benefit analysis of project alternatives that require huge investments.

There have been on-going efforts to develop state-of-the-art methodologies to address the problems of stochastic variation and associated uncertainty in predicted outputs of existing models. Under constraints of data collection, computing time, and stochastic variation, Wegener (2011) has advanced the need of modelers to work toward a theory of balanced multi-level urban models, which are as complex as necessary in scope, space, and time and yet parsimonious. Such a multi-level modeling approach has been applied to the IRPUD model developed for the Dortmund region; the model simulation takes place at three spatial scales (i.e. region, zones, and grid cells). ILUMASS adopts a similar three-tier scale of micro, meso- and macro-level modeling.

A handful of research studies in the field (e.g., Clay and Johnston 2006, Krishnamurthy and Kockleman 2003, Ševc iková, Raftery and Waddell 2011, 2007) have examined and applied methodologies for incorporating uncertainty to enhance the decision-making and evaluation capabilities of existing LUTI models. Monte Carlo simulation and multivariate regression analysis have been the main methods for assessing the distribution of outputs, which are functions of random inputs in LUTI models (see for example, Johnston and Clay 2006, Krishnamurthy and Kockelman 2003, Silva and Clarke 2002, 2005). Monte Carlo simulation, however, requires clear specification of outputs and single function inputs; these are extremely difficult for most integrated model outputs, and accuracy in approximation requires the use of high-order derivatives, further complicating the analyses (Krishnamurthy and Kockelman 2003). Ševc íková, Raftery and Waddell (2007, 2011) have modified and applied Bayesian melding, a method proposed by Raftery, Givens and Zeh (1995) and Poole and Raftery (2000), to assess uncertainty about quantities of policy interest in UrbanSim. Their results showed that simple repeated runs method produced distributions of quantities of interest that were too narrow, while Bayesian melding gave well calibrated uncertainty statements (Ševc íková, Raftery and Waddell 2007). Moreover, the application of emulators and ensembles—a statistical representation of the output of a more complex behavioral model to reduce computation times and to generate probabilistic forecasts—is being explored (e.g., Rasouli and Timmermans 2013). It is, however, early as far as research on the application of emulators to resolving uncertainty in transportation research is concerned (Rasouli and Timmermans 2014b).

Despite the growing innovation in methodologies for handling uncertainty, it is acknowledged in the literature that the outputs of different modeling frameworks are differently affected by variations in inputs and parameters. On the basis of this, it is essential that future research focuses on, among other things, understanding the growth in predicting uncertainties over time and across different model frameworks toward a principled way of addressing the problem of uncertainty (Waddell 2011).

5.2 Integrating activity-based models into LUTI models: Challenges and progress

Although there is increasing adoption of activity-based models by US metropolitan planning organizations, application of such models in Europe seems to have stagnated, while many Asian countries have demonstrated a complete lack of interest in these models (Rasouli and Timmermans 2014b). There are a number of reasons that explain the slow adoption of activity-based models. Practically, there is reluctance on the part of professionals to adopt this new approach as it requires a complete and massive substitution of their current models and associated practices (Wang, Waddell and Outwater 2011). Activity-based travel models are also fraught with the challenges of huge data requirement, stochastic variation, and output uncertainty associated with the micro-simulation methodology used. Notwith-standing the foregoing challenges, efforts are currently underway to integrate activity-based transport models with land-use models. There has been the attempt to incrementally integrate land-use models with activity-based travel models for operational use by Wang, Waddell and Outwater (2011). Other LUTI modeling frameworks including Ramblas, ILUMASS, UrbanSim, and TLUMIP also integrate the activity-based travel demand modeling paradigm.

Beyond the issue of integration, there are a number of areas needing further research in activity-based research. Experts have underscored the need for better understanding of the activity and vehicle allocation behavior among members of households; how negotiation and altruistic processes among individuals shape activity-travel patterns; the impacts of children and other mobility dependent individuals on adults activity-travel scheduling and implementation behavior; the appropriate time frame for different types of activities; and the complex interlacing of multiple time horizons that may be associated with the planning, scheduling, and execution of different activities and related travel over time

(Pinjari and Bhat 2011). Moreover, there is the growing need for a better understanding of the role of social networks in shaping activity-travel patterns in activity research beyond the descriptive and analytical narratives presented by existing empirical works (Axhausen 2005, Rasouli and Timmermans 2014b).

Future research in activity-based modeling and the integration of this research into existing LUTI modeling frameworks need to incorporate the principles of theories focusing on decision making under uncertainty to realistically capture the behavioral complexities underlying observed location and travel decisions of households. Furthermore, operational activity-based models of travel demand lack integrity across days of the week as existing models simulate activity-travel patterns of a typical day; future research needs to develop robust frameworks for conceptualizing and integrating the blurring boundaries between activity and travel episodes—resulting from the advent of smartphones, mobile computing and other information communication technology—into comprehensive activity-based LUTI modeling frameworks (Rasouli and Timmermans 2014b).

5.3 Measuring accessibility: Toward a satisfactory methodology

Accessibility impacts land values and shapes the location behavior of households and firms, which in turns impacts observed patterns of spatial interactions. Thus, to adequately assess and evaluate the longterm impacts of investment and policies affecting land use on transport and vice versa, more robust methodology is needed for deriving accessibility indices as the feedback mechanism of the land-usetransport link. However, accessibility, the key concept that links land-use with transportation is quite difficult and complex to theorize and operationalize in any meaningful and acceptable way (Geurs, De Bok, and Zondag 2012, Hanson and Giuliano 2004). Conventional approaches to accessibility measurement have included "person-based," "location-based," and "infrastructure-based" measures. A major drawback of location-based accessibility is that measures are aggregate as it treats all individuals in the reference zone as having the same level of accessibility to the destination (Hanson and Giuliano 2004). Also, Infrastructure-based accessibility measures exclude the land-use component and therefore do not correctly measure accessibility impacts of land-use strategies that affect the spatial distribution of activities (Geurs, De Bok and Zondag 2012). A "utility-based' accessibility measure (Geurs, De Bok and Zondag 2012), grounded in random utility maximization theory, and "space-time autonomy" approach have been proposed as more satisfying measures in the literature. The latter, however, is very difficult and complex to operationalize. It is also suggested that existing activity-based models be employed to develop activity-based measures of accessibility and be tested in modeling of various longer lifestyle decisions, as well as in more specific residential and workplace choices (Shiftan 2008).

5.4 Integrating the environment into LUTI models

Considerations for the environmental impacts of land use and transport in existing models are still very limited. Given that land use and transport activities impact the environment through greenhouse emissions, air pollution, and traffic-noise generation, there is the need for land-use transport models to be linked to advanced environmental sub-models (Wegener 2004). The ILUMASS project (Wagner and Wegener 2007) and TRESIS—the Transportation and Environment Strategy Impact Simulator (Hensher and Ton 2002)—constitute on-going efforts toward the integration of land use, transportation, and the environment. The UK Tyndall Centre for Climate Change Research Cities program is also developing a GIS-based integrated land-use transport model and climate change impact analysis tools to explore the implications of climate risks as a result of different spatial planning strategies that will enable urban planners to explore the trade-offs between these strategies (Ford et al. 2010).

Existing LUTI models are unable to forecast the impact of future urban-policy responses to climate change such as carbon taxes and emission trading, enforcement of anti-sprawl legislation, transport demand management through road pricing or parking fees, the redirection of transport investment to public transport, promotion of alternative vehicles or fuels, and the impacts of significant energy price increases among others (Wegener 2011). The potential impacts of these policy responses on urban location and mobility decisions, as opposed to the known impacts of individual lifestyles and preferences, and the implications for modeling techniques will be an interesting line of inquiry in future research.

6 Conclusion

This paper has provided a comprehensive overview of some 60 years of research in the field of LUTI modeling. The review has shown that the field has benefited from new possibilities accruing from advances in computing technologies including GIS and disaggregate modeling methodologies such as micro-simulation. Notwithstanding the on-going progress and innovation, there are a number of areas needing further research. Further research is needed to understand uncertainty propagation over time and across different model frameworks and to develop and apply innovative methodologies to handle the challenge of stochastic variation and associated uncertainties in disaggregate model outputs. Second, there is the need to bridge the gap between the proliferation of activity-based travel demand models and their integration with operational LUTI models in practice. Third, the capabilities of existing models need improvement with respect to integrating the environment and forecasting the impact of future urban policy responses on climate change and energy scarcity. The potential effects of increased energy prices on urban location and mobility choices of individuals and their implications for modeling methodologies are also worth exploring. Finally, robust methodologies for measuring accessibility, the key concept that links land-use and transportation, are needed to adequately evaluate the effects of land-use policies on transportation and vice versa.

Acknowledgments

The authors would like to thank the two anonymous reviewers whose comments helped to improve this paper substantially.

References

- Aditjandra P. T., C. Mulley, and J. D. Nelson. 2013. The influence of neighborhood design on travel behavior: Empirical evidence from North East England. *Transport Policy* 26: 54–65.
- Alonso, W. 1964. *Location and land use. Toward a general theory of land rent.* Cambridge, Massachusetts: Harvard University Press.
- Ajzen, I. 1985. From intentions to actions: A theory of planned behavior. In *Action Control* (11–39) edited by J. Kuhl and J. Beckmann. Heidelberg, Berlin: Springer.
- Ajzen, I. 1987. Attitudes, traits, and actions: Dispositional prediction of behavior in personality and social psychology. *Advances in Experimental Social Psychology* 20: 63.
- Ajzen, I. 1991. The theory of planned behavior. *Organizational Behavior and Human Decision Processes* 50: 179–211.
- Albeverio, S. 2008. The dynamics of complex urban systems. Heidelberg: Physica-Verlag.
- Anas, A. 1983. *The Chicago area transportation-land use analysis system.* Evanston, IL: Northwestern University.
- Anas, A. 1984. Discrete choice theory and the general equilibrium of employment, housing, and travel networks in a Lowry-type model of the urban economy. *Environment and Planning A* 16: 1489–1502.
- Anas, A. 1994. METROSIM: A unified economic model of transportation and land-use. Williamsville, NY: Alex Anas & Associates.
- Anderstig, C. and L. G. Mattsson. 1991. An integrated model of residential and employment location in a metropolitan region. *Papers in Regional Science* 70: 167–184.
- Anderstig, C. and L. G. Mattsson. 1998. Modelling land-use and transport interaction: policy analyses using the IMREL model. In *Network Infrastructure and the Urban Environment*, edited by L. Lundqvist, L. G. Mattsson, and T. Kim. Heidelberg, Berlin: Springer.
- Arentze, T., F. Hofman, H. Van Mourik, and H. Timmermans. 2000. ALBATROSS: Multiagent, rule-based model of activity pattern decisions. *Transportation Research Record* 1706: 136–144.
- Arentze, T. and H. Timmermans. 2004. A learning-based transportation oriented simulation system. *Transportation Research Part B: Methodological* 38: 613–633.
- Axhausen K. W., and T. Gäaling. 1992. Activity-based approaches to travel analysis: Conceptual frameworks, models, and research problems. *Transport Reviews* 12: 323–341.
- Axhausen, K. W. 2005. Social networks and travel: Some hypotheses. In *Social Aspects of Sustainable Transport: Transatlantic Perspectives* (90–108), edited by K. P. Donaghy, S. Poppelreuter, and G. Rudinger. Aldershot, U.K: Ashgate
- Badoe, D. A., and E. J. Miller. 2000. Transportation-land-use interaction: empirical findings in North America, and their implications for modeling. *Transportation Research Part D-Transport and Environment* 5: 235–263.
- Balmer, M., K. Meister, and K. Nagel. 2008. *Agent-based simulation of travel demand: Structure and computational performance of MATSim-T*. ETH, Eidgenössische Technische Hochschule Zürich, IVT Institut für Verkehrsplanung und Transportsysteme.
- Bamberg S., I. Ajzen, and P. Schmidt. 2003. Choice of travel mode in the theory of planned behavior: The roles of past behavior, habit, and reasoned action. *Basic and Applied Social Psychology* 25: 175–187.
- Bates, J. 2000. History of demand modeling. *Handbook of Transport Modeling* 1: 11–33.
- Batty, M. 2007. Cities and Complexity: Understanding Cities with Cellular Automata, Agent-Based Models, and Fractals. Cambridge, MA, and London: The MIT press.

- Batty, M. 2001. Agent-based pedestrian modeling—Editorial. *Environment and Planning B-Planning and Design* 28: 321–326.
- Bell, D. E. 1982. Regret in decision making under uncertainty. Operations Research 30: 961–981.
- Ben-Akiva, M., and J. L. Bowman. 1998. Integration of an activity-based model system and a residential location model. *Urban Studies* 35: 1131–1153.
- Berechman, J., and K. A. Small. 1988. Research policy and review 25. Modeling land use and transportation: An interpretive review for growth areas. *Environment and Planning* A 20: 1285–1309.
- Bernoulli, D. 1968. Specimen theoriae novae de mensura sortis. *Commentarii Academiae Scientiarum Imperialis Petropolitanae* 5 (1738): 175–192 1730–1731; (Translated into English by L. Sommer, Exposition of a new theory on the measurement of risk, *Econometrica* 22 (1954) 23–36.
- Bhat, C. R., and F. S. Koppelman. 1999. Activity-based modeling of travel demand. In *Handbook of Transportation Science* 23: 35–61, edited by R. Hall. US: Springer.
- Bhat, C. R., J. Y. Guo, S. Srinivasan, and A. Sivakumar. 2004. Comprehensive econometric microsimulator for daily activity-travel patterns. *Transportation Research Record* 1894: 57–66.
- Boschmann, E. E. 2011. Job access, location decision, and the working poor: A qualitative study in the Columbus, Ohio, metropolitan area. *Geoforum* 42: 671–682.
- Bonabeau, E. 2002. Agent-based modeling: Methods and techniques for simulating human systems. *Proceedings of the National Academy of Sciences of the United States of America* 99: 7280–7287.
- Boulding, K. E. 1956. General systems theory-the skeleton of science. *Management Science* 2: 197–208.
- Bowman, J. L. 1998. Day activity schedule approach to travel demand analysis. Doctor of Philosophy Thesis submitted to the Department of Civil and Environmental Engineering, Massachusetts Institute of Technology.
- Bowman, J. L. and M. A. Bradley. 2005. Activity-based travel forecasting model for SACOG: Technical memos numbers 1-11. http://jbowman. net.
- Bradley, M., J. Bowman, and B. Griesenbeck. 2009. SACSIM: an applied activity-based model system with fine-level spatial and temporal resolution. *Journal of Choice Modelling* 3(1): 5e31.
- Brotchie, J. F. 1984. Technological change and urban form. Environment and Planning A 16: 583–596.
- Castle, C. J. E., and A. T. Crooks. 2006. Principles and concepts of agent-based modeling for developing geospatial simulations. (CASA Working Papers) URL:http://eprints.ucl.ac.uk/3342/.
- Bura, S., F. Guérin-Pace, H. Mathian, D. Pumain, and L. Sanders. 1996. Multiagent systems and the dynamics of a settlement system. *Geographical Analysis* 28: 161-178.
- Cervero, R. J., and J. Landis. 1997. Twenty years of the Bay Area Rapid Transit System: Land use and development *Impacts Transportation Research A* 31: 309–333.
- Chang, J. S. 2006. Models of the relationship between transport and land-use: A review. *TransportReviews* 26: 325–350.
- Chapin, F. S. 1974. *Human Activity Patterns in the City: Things People Do in Time and Space*. New York: Wiley.
- Chowdhury, T. A., D. M. Scott, and P. S. Kanaroglou. 2013. Urban form and commuting efficiency: A comparative analysis across time and space. *Urban Studies* 50: 191–207.
- Christensen, K. S. 1999. *Cities and Complexity: Making Intergovernmental Decisions.* Thousand Oaks, CA: Sage Publications
- Clay, M. J., and R. A. Johnston. 2006. Multivariate uncertainty analysis of an integrated land use and transportation model: MEPLAN. *Transportation Research Part D: Transport and Environment* 11: 191–203.
- Clarke, M. I. 1986. Activity modelling-a research tool or a practical planning technique. In *Behavioral Research for Transport Policy*. Utrecht, Nertherlands: VNU Science Press, (pp. 3–15).

- Crease, P., and T. Reichenbacher. 2013. Linking time geography and activity theory to support the activities of mobile information seekers. *Transactions in GIS* 17: 507–525.
- Crecine, J. P. 1964. TOMM. Pittsburgh: Department of City and Regional Planning. RP Technical Bulletin, No. 6.
- Davidson, W., R. Donnelly, P. Vovsha, J. Freedman, S. Ruegg, J. Hicks, J. Castiglione, and R. Picado. 2007. Synthesis of first practices and operational research approaches in activity-based travel demand modeling. *Transportation Research Part A: Policy and Practice* 41: 464–488.
- De Bruijn, G. J., S. P. J., Kremers, A. Singh, B. Van Den Putte, and W. Van Mechelen. 2009. Adult active transportation adding habit strength to the theory of planned behavior. *American Journal of Preventive Medicine* 36: 189–194.
- de la Barra, T. D. L. 1989. *Integrated Land Use and Transport Modeling: Decision Chains and Hierarchies*. Cambridge: Cambridge University Press.
- Dong, X., M. E. Ben-Akiva, J. L. Bowman, and J. L. Walker. 2006. Moving from trip-based to activity-based measures of accessibility. *Transportation Research Part A: Policy and Practice* 40: 163–180.
- Donnelly, R. and W. J. Upton. 1998. The development of integrated land use-transport models in Oregon. Transportation, land use, and air quality: making the connection. Conference proceedings, May 8, 1998. (pp. 701–710). American Society of Civil Engineers.
- Echenique, M., D. Crowther, and W. Lindsay. 1969. A spatial model of urban stock and activity. Regional Studies 3: 281–312.
- Echenique, M. H., A. D. J. Flowerdew, J. D. Hunt, T. R. Mayo, I. J. Skidmore, and D. C. Simmonds. 1990. The MEPLAN models of Bilbao, Leeds and Dortmund. *Transport Reviews*, 10: 309–322.
- Eluru, N., A. R. Pinjari, J. Y. Guo, I. N. Sener, S. Srinivasan, R. B. Copperman, and C. R. Bhat. 2008. Population updating system structures and models embedded in the comprehensive econometric microsimulator for urban systems. Transportation Research Record: Journal of the Transportation Research Board 2076(1): 171–182.
- Ettema, D. 1996. Activity based travel demand modeling. Doctor of Philosophy, Technische Universiteit Eindhoven Netherlands.
- Ettema, D., Borgers, A. and Timmermans, H. 1996. SMASH (Simulation model of activity scheduling hueristics): Some simulations. *Transportation Research Record: Journal of the Transportation Research Board* 1551(1): 88–94.
- Feldman, O., R. Mackett, E. Richmond, D. Simmonds, and V. Zachariadis. 2010. A microsimulation model of household location. *In Residential Location Choice Models and Applications*, edited by F. Pagliara, J. Preston, and D. Simmonds. Heidelberg, Berlin: Springer.
- Fishburn, P. C. 1989. Non-transitive measurable utility for decision under uncertainty. *Journal of Mathematical Economics* 18: 187–207.
- Foerster, J. F. 1979. Mode choice decision process models: a comparison of compensatory and non-compensatory structures. *Transportation Research Part A: General* 13: 17–28.
- Ford, A., S. Barr, R. Dawson, M. Batty, and J. Hall. 2010. Integrating a Gis based land-use transport model and climate change impact assessment analysis for sustainable urban development of London to 2100. *Proceedings of the First International Conference on Sustainable Urbanization* 1138–1147.
- Forrester, J. W. 1993. System dynamics and the lessons of 35 years. In *A Systems-Based Approach to Policymaking* (pp. 199–240). Springer US.
- Fox, M. 1995. Transport planning and the human activity approach. *Journal of Transport Geography* 3: 105–116.
- Gärling, T., I. C. Brännäs, J. Garvill, L. G. Golledge, S. Gopal, E. Holm, E. and Lindberg. 1989. Household activity scheduling. In *Transport Policy, Management & Technology Towards 2001: Selected Pro-*

- ceedings of the Fifth World Conference on Transport Research. pp. 235–248. Ventura, CA: Western Periodicals.
- Geurs, K. T., M. De Boks, and B. Zondag. 2012. Accessibility benefits of integrated land use and public transport policy plans in the Netherlands. In *Accessibility Analysis and Transport Planning: Challenges for Europe and North America*, edited by Karst T. Geurs, Kevin J. Krizek, and Aura Reggiani. Massachusetts, USA: Edward Elgar Publishing, Inc.
- Gim, T. H. T. 2013. The relationships between land use measures and travel behavior: A meta-analytic approach. *Transportation Planning and Technology* 36: 413–434.
- Gilbert, N. 2008. Agent-Based Models. Sage London, UK.
- Goldner, W., S. Rosenthall, and J. Meredith. 1972. Projective land use model PLUM: Theory and application. Berkeley: University of California, Institute of Transportation and Traffic Engineering.
- Grunfelder, J., and T. S. Nielsen. 2012. Commuting behavior and urban form: A longitudinal study of a polycentric urban region in Denmark. *Geografisk Tidsskrift-Danish Journal of Geography* 112: 2–14.
- Haag, G. 1990. Master equations. In *Urban Dynamics: Designing an integrated model*, edited by C. S. Bertuglia, G. Leonardi, A. G. Wilson (pp. 69-83). London/ New York: Routledge.
- Habib, M. A., E. J. Miller, and B. T. Mans. 2011. Modeling of job mobility and location choice decisions. *Transportation Research Record: Journal of the Transportation Research Board* 2255.1 (2011): 69–78.
- Hagerstrand T. 1970. What about people in regional science? *Papers of the Regional Science Association* 24: 1–12.
- Handy, S., X. Cao, and P. Mokhtarian. 2005. Correlation or causality between the built environment and travel behavior? Evidence from Northern California. *Transportation Research Part D: Transport and Environment* 10: 427–444.
- Hansen, W. G. 1959. How accessibility shapes land use. *Journal of the American Institute of Planners*, 25(2): 73–76.
- Hanson, S. and Giuliano, G. 2004. *The Geography of Urban Transportation*. 3rd ed. New York; London: The Guilford Press.
- Harris, B. 2001. The anatomy of microsimulation. *Proceedings of the 7th International Conference on Computers in Urban Planning and Urban Management*. University of Hawaii.
- Haustein, S., and M. Hunecke. 2007. Reduced use of environmentally friendly modes of transportation caused by perceived mobility necessities: An extension of the theory of planned behavior. *Journal of Applied Social Psychology* 37: 1856–1883.
- Heath Y., and R. Gifford. 2002. Extending the theory of planned behavior: Predicting the use of public transportation. *Journal of Applied Social Psychology* 32: 2154–2189.
- Hensher D. A. and T. Ton. 2002. TRESIS: A transportation, land use and environmental strategy impact simulator for urban areas. *Transportation* 29: 439–457.
- Hunt J. D. 2010. Stated preference examination of factors influencing residential attraction. In *Residential Location Choice Models and Applications*, edited by F. Pagliara, J. Preston, and D. Simmonds. Heidelberg, Dordrecht, London, New York: Springer. http://citeseerx.ist.psu.edu/viewdoc/download?doi=10.1.1.41.1128&rep=rep1&type=pdf.
- Hunt, J. D., J. E. Abraham, D. De Silva, M. Zhong, J. Bridges, and J. Mysko. (2008). Developing and applying a parcel-level simulation of developer actions in Baltimore. In *Transportation Research Board 87th Annual Meeting* (No. 08-2593)
- Hunt, J. D., D. S. Kriger, and E. J. Miller. 2005. Current operational urban land-use-transport modeling frameworks: A review. *Transport Reviews* 25: 329–376.
- Iacono, M., D. Levinson, and A. El-Geneidy. 2008. Models of transportation and land use change: A

- guide to the territory. Journal of Planning Literature. 22: 323-340.
- Innocenti A., P. Lattarulo, and M. G. Pazienza. 2013. Car stickiness: Heuristics and biases in travel choice. *Transport Policy*. 25: 158–168.
- Jin X. B., and R. White. 2012. An agent-based model of the influence of neighborhood design on daily trip patterns. *Computers Environment and Urban Systems* 36: 398–411.
- Johnston, R. A., and M. J. Clay. 2006. Multivariate uncertainty analysis of an integrated land use and transportation model. *Transportation Research Part D: Transport and Environment* 11(3): 191–203.
- Johnston, R. A., D. R. Shabazian, and S. Gao/ 2003. UPlan: A versatile urban growth model for transportation planning. *Transportation Research Record: Journal of the Transportation Research Board* 1831: 202–209.
- Jones, P. M., M. C. Dix, M. I. Clarke, and I. G. Heggie. 1983. *Understanding travel behavior*. Aldershot, England: Gower.
- Kahneman D., and A. Tversky. 1979. Prospect theory: An analysis of decision under risk. *Econometrica: Journal of the Econometric Society* 47(2): 263–291.
- Kim, J. H., F. Pagliara, and J. Preston. 2005. The intention to move and residential location choice behavior. *Urban Studies* 42: 1621–1636.
- Kitamura, R. 1988. An evaluation of activity-based travel analysis. *Transportation* 15(1–2): 9-34.
- Krishnamurthy, S., and K. M. Kockelman. 2003. Propagation of uncertainty in transportation land use models: Investigation of DRAM-EMPAL and UTPP predictions in Austin, Texas. *Transportation Research Record* 1831: 219–229.
- Landis, J., and M. Zhang. 1998. The second generation of the California urban futures model. Part 1: Model logic and theory. *Environment and Planning B* 25: 657–666.
- Landis, J. D. 1994. The California urban futures model: a new generation of metropolitan simulation models. http://www.uctc.net/papers/244.pdf.
- Lee, B. H. Y., and P. Waddell. 2010. Residential mobility and location choice: A nested logit model with sampling of alternatives. *Transportation* 37: 587–601.
- Leong, W. Y., and D. A. Hensher. 2012. Embedding decision heuristics in discrete choice models: A review. *Transport Reviews* 32: 313–331.
- Lin, H. Z., H. P. Lo, and X. J. Chen. 2009. Lifestyle classifications with and without activity-travel patterns. *Transportation Research Part A: Policy and Practice* 43: 626–638.
- Loomes, G., and R. Sugden. 1982. Regret theory: An alternative theory of rational choice under uncertainty. *The Economic Journal* 92(368): 805–824.
- Loomes, G., and R. Sugden. 1987. Some implications of a more general form of regret theory. *Journal of Economic Theory* 41: 270–287.
- Lowry, I. S. 1964. A Model of Metropolis. Santa Monica, CA: RAND Corporation.
- Lundqvist, L. 2003. Land-use and travel behavior. A survey of some analysis and policy perspectives. *EJTIR* 3: 299–313.
- Mackett, R. L. 1983. Leeds Integrated Land-Use Transport Model (LILT). No. SR 791 (monograph). http://trid.trb.org/view.aspx?id=203733.
- Mackett, R. L. 1990. The systematic application of the LILT model to Dortmund, Leeds and Tokyo. *Transport Reviews* 10: 323–338.
- Mackett, R. L. 1991. LILT and MEPLAN: A comparative analysis of land-use and transport policies for Leeds. *Transport Reviews* 11: 131–154.
- Mackett, R. L. 1993. Structure of linkages between transport and land-use. *Transportation Research Part B-Methodological* 27: 189–206.
- Malayath, M., and A. Verma. 2013. Activity based travel demand models as a tool for evaluating sustain-

- able transportation policies. Research in Transportation Economics 38: 45-66.
- Martinez, F. 1996. MUSSA: land use model for Santiago city. *Transportation Research Record* 1552: 126-134.
- Martinez, F. J. 1992. The bid choice land-use model—an integrated economic framework. *Environment and Planning A* 24: 871–885.
- Martinez, L. M., J. M. Viegas, and E. A. Silva. 2007. Zoning decisions in transport planning and their impact on the precision of results. *Transportation Research Record* 1994: 58–65.
- Mayerthaler, A., R. Haller, and G. Emberger. 2009. Modelling land-use and transport at a national scale—The MARS Austria model. In 49th European Congress of the Regional Science Association International. www.ivv.tuwien.ac.at/fileadmin/mediapool-verkehrsplanung/Diverse/Forschung/National/FWF/ERSA_Conference_Paper_MARS_Austria_V10.pdf.
- Mcfadden, D. 1973. Conditional logit analysis of qualitative choice behaviour. In *Frontiers of Econometrics*, edited. by P. Zarembka. New York: Academic Press.
- McNally, M. G. 2000. The activity approach. In *Handbook of Transport Modeling*, edited by D. A. Hensher, and K. J. Button. Oxford: Pergamon.
- McNally, M. G., and C. Rindt. 2007. The Activity-Based Approach. URL:http://escholarship.org/uc/item/86h7f5v0.
- Meurs, H., and R. Haaijer. 2001. Spatial structure and mobility. *Transportation Research Part D: Transport and Environment* 6: 429–446.
- Miller, E. J., and P. A. Salvini. 1998. The integrated land use, transportation, and environment (ILUTE) modeling system: A framework. http://www.civ.utoronto.ca/sect/traeng/ilute/downloads/conference_papers/miller-salvini_trb-98.pdf.
- Miller, H. J. 2005. Necessary space-time conditions for human interaction. *Environment and Planning B-Planning and Design* 32: 381–401.
- Miller, H. J., and S. A. Bridwell. 2009. A field-based theory for time geography. *Annals of the Association of American Geographers* 99: 49–75.
- Miller, E. J., and M. J. Roodra. 2003. A prototype model of household activity/travelscheduling. In TRB Annual Meeting CD-ROM, pp.1e20
- Miller, E. J., B. Farooq, F. Chingcuanco, and D. Wang. 2011. Historical Validation of Integrated Transport. Land Use Model System. *Transportation Research Record: Journal of the Transportation Research Board* 2255(1): 91–99.
- Miyamoto, K. and R. Udomsri. 1996. An Analysis System for Integrated Policy Measures.
- Regarding land-use, transport and the environment in a metropolis. In *Transport, Land-Use and the Environment*. Y. Hayashi, and J. Roy. US: Springer.
- Miyamoto, K., V. Vichiensan, V. Sugiki, N. and K. Kitazume. 2007. Applications of RURBAN integrated with a transport model in detailed zone system. http://www.k5.dion.ne.jp/~miyamoto/wctr07_rurban_revised.pdf.
- Moeckel, R., C. Schürmann, and M. Wegener. 2002. Microsimulation of urban land use. http://www-sre.wu.ac.at/ersa/ersaconfs/ersa02/cd-rom/papers/261.pdf.
- Mongin P. 1997. Expected utility theory. *Handbook of Economic Methodology.* edited by Davis, J., W. Hands, U. Maki and Edward Elgar, London (1997), pp. 342–350.
- Naess, P. 2013. Residential location, transport rationales and daily-life travel behavior: The case of Hangzhou metropolitan area, China. *Progress in Planning* 79: 5-54.
- Nagel, K. and Rickert, M. 2001. Parallel implementation of the TRANSIMS micro-simulation. *Parallel Computing* 27, 1611-1639.
- Nelson, A. C., and T. W. Sanchez. 1997. Exurban and suburban households: A departure from tradi-

- tional location theory? Journal of Housing Research 8: 249–276.
- Nguyen-Luong, D. 2008. An Integrated Land-Use Transport Model for the Paris Region (SIMAURIF): Ten Lessons Learned after Four Years of Development (Paris: IAURIF). http://mit.edu/11.521/proj08/readings/D_Mes_documentsDNLpredit3ERSA_2008article_SIMAURIF_10_lessons.pdf (accessed 17 July 2014).
- Outwater, M. L., and B. Charlton. 2008. The San Francisco model in practice validation, testing, and application. *Innovations in Travel Demand Modeling: Papers. Transportation Research Board Conference Proceedings* 42 (2).
- Pagliara, F., J. Preston, and H. J. Kim. 2010. The impact of transport policy on residentiallocation. *In Residential Location Choice Models and Applications*, edited by F. Pagliara, J. Preston, and D. Simmonds. Heidelberg, Dordrecht, London, New York: Springer.
- Pagliara, F., and A. Wilson. 2010. The state-of-the-art in building residential location models. *In Residential Location Choice Models and Applications*, edited by F. Pagliara, J. Preston, and D. Simmonds. Heidelberg, Dordrech, London, New York: Springer.
- Payne, J. W., J. R. Bettman, and E. J. Johnson. 1993. *The Adaptive Decision Maker*. Cambridge: Cambridge University Press.
- PB, J. Bowman, and M.A. Bradley, 2006. Regional Transportation Plan Major Update Project for the Atlanta Regional Commission, General Modeling Task 13 (Activity/Tour-Based Models). Progress Report for the Year 2005
- PB Consult, 2005. The MORPC Travel Demand Model Validation and Final Report. Prepared for the Mid-Ohio Region Planning Commission.
- Pendyala, R. M., R. Kitamura, A. Kikuchi, T. Yamamoto, and S. Fujji. 2005. FAMOS: Florida activity mobility simulator. *Proceedings of the 84th Annual Meeting of the Transportation Research Board* Washington, DC, January 9–13, 2005 (CD Rom).
- Pendyala, R. M., R. Kitamura, C. Chen, and E. I. Pas. 1997. An activity-based microsimulation analysis of transportation control measures. *Transport Policy* 4(3): 183e192
- Peters, P., S. Kloppenburg, and S. Wyatt. 2010. Co-ordinating passages: Understanding the resources needed for everyday mobility. *Mobilities* 5: 349–368.
- Pfaffenbichler, P. 2011. Modeling with systems dynamics as a method to bridge the gap between politics, planning and science? Lessons learnt from the development of the land use and transport model MARS. *Transport Reviews* 31: 267–289.
- Pfaffenbichler, P., G. Emberger, and S. Shepherd. 2010. A system dynamics approach to land use transport interaction modelling: The strategic model MARS and its application. *System Dynamics Review* 26: 262–282.
- Pinjari, A. R., and C. R. Bhat. 2011. Activity-based travel demand analysis. *A Handbook of Transport Economics* 10: 213–248.
- Poole, D., and A. E. Raftery. 2000. Inference for deterministic simulation models: The Bayesian melding approach. *Journal of the American Statistical Association* 95: 1244–1255.
- Putman, S. H. 1991. Integrated Urban Models. *New Research and Applications of Optimization and Dynamics*. London: Pion.
- Putman, S. H. 1998. Results from implementation of integrated transportation and land use models in metropolitan regions. In *Network Infrastructure and the Urban Environment* (pp. 268–287). Berlin–Heidelberg: Springer.
- Putnam, S. H. 1983. *Integrated urban models: policy analysis of transportation and land use.* London: Pion. Raftery, A. E., G. H. Givens, and J. E. Zeh. 1995. Inference from a deterministic population dynamics model for bowhead whales. *Journal of the American Statistical Association* 90: 402–416.

- Railsback, S. F., S. L. Lytinen, and S. K. Jackson. 2006. Agent-based simulation platforms: Review and development recommendations. *Simulation* 82: 609–623.
- Railsback, S. F., and V. Grimm. 2011. *Agent-based and individual-based modeling: A practical introduction*. Oxfordshire UK: Princeton University Press
- Rasouli S., and H. Timmermans. 2013. Using emulators to approximate predicted performance indicators of complex microsimulation and multiagent models of travel demand. *Transportation Letters* 5: 96–103.
- Rasouli, S., and H. Timmermans. 2014a. Applications of theories and models of choice and decision-making under conditions of uncertainty in travel behavior research. *Travel Behaviour and Society* 1(3), 79-90.
- Rasouli, S., and H. Timmermans. 2014b. Activity-based models of travel demand: Promises, progress and prospects. *International Journal of Urban Sciences* 18: 31–60.
- Recker, W. W. 2001. A bridge between travel demand modeling and activity-based travel analysis. *Transportation Research Part B-Methodological* 35: 481–506.
- Recker, W. W. 1995. The household activity pattern problem: General formulation and solution. *Transportation Research Part B: Methodological* 29: 61–77
- Recker, W. W., and T. F. Golob, 1979. A non-compensatory model of transportation behavior based on sequential consideration of attributes. *Transportation Research Part B: Methodological* 13: 269–280.
- Recker, W. W., M. G. Mcnally, and G. S. Root. 1986. A model of complex travel behavior: Part II—An operational model. *Transportation Research Part A: General* 20, 319–330.
- Rho, J. H. and T. J. Kim. 1989. Solving a three-dimensional urban activity model of land use intensity and transport congestion. *Journal of Regional Science* 29: 595-61
- Ricardo, D. 1821. On the Principles of Political Economy and Taxation London: Murray.
- Samet, R. H. 2013. Complexity, the science of cities and long-range futures. Futures 47: 49–58.
- Sanders, L., D. Pumain, H. Mathian, F. Guérin-Pace, and S. Bura. 1997. SIMPOP: A multiagent system for the study of urbanism. *Environment and Planning B* 24: 287–306.
- Savage, L. J. 1954. The Foundations of Statistics. New York: Wiley.
- Ševčiková, H., A. E. Raftery, and P. A. Waddell. 2007. Assessing uncertainty in urban simulations using Bayesian melding. *Transportation Research Part B: Methodological* 41: 652–669.
- Ševčiková, H., A. E. Raftery, and P. A. Waddell. 2011. Uncertain benefits: Application of bayesian melding to the Alaskan way viaduct in Seattle. *Transportation Research Part A: Policy and Practice* 45: 540–553.
- Shiftan, Y. 2008. The use of activity-based modeling to analyze the effect of land-use policies on travel behavior. *The Annals of Regional Science* 42: 79–97.
- Simmonds, D. 2001. The objectives and design of a new land-use modeling package: DELTA. In *Regional science in business*, pp. 159–188. Berlin–Heidelberg: Springer.
- Simmonds, D., and B. Still. 1999. DELTA/START: Adding land use analysis to integrated transport models. In *World Transport Research: Selected Proceedings of the 8th World Conference on Transport Research* 4. Antwerp, Belgium, July 12–17, 1998.
- Simon, H. A. 1955. A behavioral model of rational choice. *The Quarterly Journal of Economics.* 69: 99–118.
- Simon, H. A. 1957. Models of Man: Social and Rational. Oxford, England: Wiley.
- Simon, H. A. 2000. Bounded rationality in social science: today and tomorrow, *Mind and Society* 1: 25–39.
- Smith, L., R. Beckman, D. Anson, K. Nagel, and M. Williams. 1995. *TRANSIMS: Transportation Analysis and Simulation System*. Los Alamos, NM: Los Alamos National Lab.

- Silva, E. A., and K. C. Clarke. 2002. Calibration of the SLEUTH urban growth model for Lisbon and Porto, Portugal. *Computers, Environment and Urban Systems*. 26: 525–552.
- Silva, E. A., and K. C. Clarke. 2005. Complexity, emergence and cellular urban models: Lessons learned from applying SLEUTH to two Portuguese metropolitan areas. *European Planning Studies* 13: 93–115.
- Silva, E. A. 2009. Effects of the modifiable areal unit problem on the delineation of traffic analysis zones. *Environment and Planning B: Planning and Design* 36: 625–643.
- Silva, E. A. (2011). Cellular automata and agent base models for urban studies: From pixels to cells to hexa-dpi's. In *Urban Remote Sensing: Monitoring, Synthesis and Modeling in the Urban Environment*, pp. 323-334, edited by X. Yang. Chichester, UK: John Wiley & Sons, Ltd.
- Silva, E., and N. Wu. 2012. Surveying models in urban land studies. *Journal of Planning Literature* 27: 139–152.
- Starmer, C. 2000. Developments in non-expected utility theory: The hunt for a descriptive theory of choice under risk. *Journal of Economic Literature* 38(2): 332–382.
- Tilahun, N., and D. Levinson. 2013. Selfishness and altruism in the distribution of travel time and income. *Transportation* 40: 1043–1061.
- Timmermans, H. 2003. The saga of integrated land use-transport modeling: How many more dreams before we wake up? http://www.ivt.ethz.ch/news/archive/20030810_IATBR/timmermans.pdf.
- Tversky, A. 1969. Intransitivity of preferences. Psychological Review 76: 31.
- Tversky, A. 1975. A critique of expected utility theory: Descriptive and normative considerations. *Erkenntnis* 9: 163–173.
- Veldhuisen J., H. Timmermans, and L. Kapoen. 2000. RAMBLAS: A regional planning model based on the microsimulation of daily activity travel patterns. *Environment and Planning A* 32: 427–443.
- Von Bertalanffy, L. 1950. An outline of general system theory. *British Journal for the Philosophy of Science* 1: 134–165
- Von Bertalanffy, L. 1993. General system theory. *General systems* 1(1): 11–17.
- Von Neumann, J., and O. Morgenstern. 1944. *Theory of Games and Economic Behavior*. Princeton, New Jersey: Princeton University Press
- Von Thünen, J. 1826. The Isolated State. London: Pergamon Press
- Vovsha, P., and K. A. Chiao. 2008. Development of New York Metropolitan Transportation Council Tour-Based Model. *Innovations in Travel Demand Modeling: Papers. Transportation Research Board Conference Proceedings* 42(2).
- Waddell, P. 1993. Exogenous workplace choice in residential location models: Is the assumption valid? *Geographical Analysis* 25: 65–82.
- Waddell, P. 1997. Household choice and urban structure: a reassessment of the behavioral foundations of urban models of housing, labor and transportation markets. Aldershot: Ashgate.
- Waddell, P. 2000. A behavioral simulation model for metropolitan policy analysis and planning: Residential location and housing market components of UrbanSim. *Environment and Planning B* 27: 247–264.
- Waddell, P. 2002. UrbanSim: Modeling urban development for land use, transportation, and environmental planning. *Journal of the American Planning Association* 68: 297–314.
- Waddell, P., A. Borning, M. Noth, N. Freier, M. Becke, and G. Ulfarsson. 2003. Microsimulation of urban development and location choices: Design and implementation of UrbanSim. *Networks and Spatial Economics* 3: 43–67.
- Waddell, P., C. Bhat, N. Eluru, L. Wang, and R. M. Pendyala. 2007. Modeling interdependence in household residence and workplace choices. *Transportation Research Record*. 2003: 84–92.

- Waddell, P. 2011. Integrated land use and transportation planning and modeling: Addressing challenges in research and practice. *Transport Reviews* 31: 209–229.http://www.urbansim.org/pub/Research/ Research/Papers/IATBR_Paper.pdf.
- Wang, L. M., P. Waddell, and M. L. Outwater. 2011. Incremental integration of land use and activity-based travel modeling workplace choices and travel demand. *Transportation Research Record: Journal of the Transportation Research Board* 2255(1), 1-10.
- Wagner, P., and M. Wegener. 2007. Urban land use, transport and environment models: Experiences with an integrated microscopic approach. *The Planning Review* 43: 45–56.
- Wardman, M. 1988. A comparison of revealed preference and stated preference models of travel behavior. *Journal of Transport Economics and Policy* 22(1): 71–91.
- Wegener, M. 1996. Reduction of CO2 emissions of transport by reorganization of urban activities. In *Land Use, Transport and the Environment*, edited by Y. Hayashi, and J. Roy. Dordrecht: Kluwer Academic Publishers.
- Wegener, M. 1982. Modeling urban decline: A multilevel economic-demographic model for the Dortmund region. *International Regional Science Review* 7: 217–241.
- Wegener, M. 2004. Overview of land-use transport models. *Handbook of Transport Geography and Spatial Systems* 5: 127–146.
- Wegener, M. 2011. From macro to micro—How much micro is too much? *Transport Reviews* 31: 161–177.
- Wilson, A. G. 1970. Entropy in Urban and Regional Modeling. London: Pion Ltd.
- Wingo, L., Jr. 1961. Transportation and Urban Land. Washington, DC: Resources for the Future, Inc.
- Wu, N., and E. A. Silva. 2010. Artificial intelligence solutions for urban land dynamics: a review. *Journal of Planning Literature* 24: 246–265.
- Xu, M., M. A. P. Taylor, and S. L. Hamnett. 2005. LUTDMM: An Operational Prototype of a Microsimulation Travel Demand System for Transport-Land Use Studies. *Transportation and the Economy* 420–430.
- Yang, J. W., and J. Ferreira. 2008. Choices versus choice sets: A commuting spectrum method for representing job-housing possibilities. *Environment and Planning B-Planning and Design* 35: 364–378.
- Yang, L. Y., G. Zheng, and X. N. Zhu. 2013. Cross-nested logit model for the joint choice of residential location, travel mode, and departure time. *Habitat International* 38: 157–166.
- Young, W. 1984. A non-tradeoff decision-making model of residential location choice. *Transportation Research Part A: General* 18: 1-11.
- Zhu, W., and H. Timmermans. 2010. Cognitive process model of individual choice behavior incorporating principles of bounded rationality and heterogeneous decision heuristics. *Environment and Planning B-Planning and Design* 37: 59–74.