



Article Quality Assessment and Rehabilitation of Mountain Forest in the Chongli Winter Olympic Games Area, China

Xiaoqian Liang ^{1,†}, Tao Yang ^{1,†}, Jianzhi Niu ^{1,*}, Linus Zhang ², Di Wang ¹, Jiale Huang ¹, Zhenguo Yang ¹ and Ronny Berndtsson ²

- ¹ School of Soil and Water Conservation, Beijing Forestry University, Beijing 100083, China; lxqian96@bjfu.edu.cn (X.L.); Yangtao97@bjfu.edu.cn (T.Y.); wangdidi1020@163.com (D.W.); peaonia@bjfu.edu.cn (J.H.); yangzhenguo@bjfu.edu.cn (Z.Y.)
- ² Department of Water Resources Engineering, Center for Middle Eastern Studies, Lund University, SE-221 00 Lund, Sweden; linus.zhang@tvrl.lth.se (L.Z.); ronny.berndtsson@tvrl.lth.se (R.B.)
- * Correspondence: nexk@bjfu.edu.cn
- + These authors contributed equally to this work.

Abstract: Spurred by the degraded forest in the 2022 Chongli Winter Olympic Games area, the Chinese government initiated a national program for mountain forest rehabilitation. We developed a method to assess the quality of mountain forests using an index system composed of stand structure, site conditions, and landscape aesthetics at three criteria levels. The method involves index weights determined by the analytical hierarchy process (AHP) and entropy method. The results show that landscape aesthetics was the most important measure for the criterion layer. Slope aspect and naturalness were the most and second-most important indices, respectively, for the alternative layer. The quality of the mountain forest in the Chongli area was divided into four grades. The area had 7.8% with high quality, 46.7% with medium quality, 36.6% with low quality, and 8.9% with inferior quality. In total 76.6% of the damaged forest were distributed on sloping and steep sloping ground at 1700 to 2050 m altitude, and Betula platyphylla Sukaczev and Larix gmelinii var. principis-rupprechtii (Mayr) Pilg. were the predominating trees. The damaged forest was divided into over-dense, over-sparse, degraded, inappropriate tree species, and inferior landscape forest. For different types of damaged forest, corresponding modification measures were proposed. The methods developed in this study can be used for rehabilitation projects to improve the quality of degraded forests in mountainous temperate areas.

Keywords: 2022 Winter Olympics; Chongli district of Zhangjiakou City; forest quality; damaged forest; analytical hierarchy process; entropy method

1. Introduction

Forests are important resources of the terrestrial ecosystems and an important ecological guarantee for human survival and development [1]. China is implementing large-scale forest protection projects involving returning farmland to natural forests [2,3]. This entails not just expanding the natural forest area but also by emphasizing forest quality and biodiversity. Forest quality reflects the function and value of the forest's ecological, social, and economic benefits [4]. It not only includes the inherent attributes of the forest, but also necessary ecosystem services for various needs of humans [5]. During the last century, excessive cultivated land expansion, grazing development, and deforestation for energy purposes have decreased the world's natural forests [6]. This is causing a loss of invaluable ecosystems and natural resources for humankind. Establishment of forest quality assessment systems are the basis for understanding the status of forest quality, which will help us to better monitor and follow up the conditions of the forest stand and to take timely measures such as adapted restoration or afforestation. The success of forest restoration is inseparable from good forest governance and management practices. For example, the forest



Citation: Liang, X.; Yang, T.; Niu, J.; Zhang, L.; Wang, D.; Huang, J.; Yang, Z.; Berndtsson, R. Quality Assessment and Rehabilitation of Mountain Forest in the Chongli Winter Olympic Games Area, China. *Forests* **2022**, *13*, 783. https:// doi.org/10.3390/f13050783

Academic Editors: Jurij Diaci, Christel Kern and Hiromi Mizunaga

Received: 19 April 2022 Accepted: 12 May 2022 Published: 18 May 2022

Publisher's Note: MDPI stays neutral with regard to jurisdictional claims in published maps and institutional affiliations.



Copyright: © 2022 by the authors. Licensee MDPI, Basel, Switzerland. This article is an open access article distributed under the terms and conditions of the Creative Commons Attribution (CC BY) license (https:// creativecommons.org/licenses/by/ 4.0/). restoration project in Sabah, Malaysia promotes the restoration of natural forests and the construction of artificial forests through measures such as reforestation and tending. The results show that the implementation of sustainable forest management not only improves wood production, but also has great significance for the protection of animals and biodiversity in the region [7]. In general, forest restoration projects improve the knowledge on the selection of tree species, planting methods, seedlings, and other professional techniques, as well as the enthusiasm of local people to participate in environmental rehabilitation [8].

After it was announced that Beijing and Zhangjiakou had successfully won the right to host the 2022 Winter Olympics, Chongli District (Zhangjiakou City) in July 2015, a lot of efforts were started to strengthen forest resource protection and large-scale development to implement greening and afforestation. It was realized that the area faced problems with low biodiversity, single tree species, uneven distribution, and low forest coverage [9,10]. Additionally, several forest areas were decaying in the region. The causes of degradation in Chongli District were identified to be multiple. The region is situated in a semi-humid area where soil layers are thin, thus, less tree species are suitable for the region. The afforestation, single species, and extensive cultivation [11]. This has not improved biodiversity and has caused several areas with wide-ranging forest quality problems. To improve the conditions, it was necessary to develop a method to assess the quality of semi-arid mountain forests from a multidisciplinary viewpoint.

Damaged forests have a low function regarding ecosystem services [12]. The combination of human activities, high afforestation pressure, and environmental conditions are the main factors for generation of degraded forests [13,14]. This involves many processes such as the stagnation of forest ecosystem renewal, inability to form a stable forest structure, and low ecological functioning [15]. In general, damaged or degraded forests can be defined as being affected by man-made or natural factors, leading to stagnation, or the decreasing of forest ecosystem succession, forming canopy closure stands with low density, poor aesthetics, and irrational forest structure. In view of the complexity of the problem and the number of different processes involved in forest quality and biodiversity, objective and semi-objective techniques are necessary for assessment. Yet, no specific method has been devised for this purpose. However, the analytic hierarchy process and entropy method have been widely used in water quality evaluation, ecological environment evaluation, geological disasters susceptibility assessment, economic development evaluation, and other research fields [14–21]. Thus, we developed an assessment technique for forest quality involving these methods.

Consequently, the objective of the present study was to evaluate these techniques to assess the quality of semi-humid mountain forests. We chose to use these techniques to form a mountain forest quality assessment system and analyzed the mountain forest quality and the distribution of the damaged forest in the Chongli area. The adopted forest classification and rehabilitation measures can provide a robust management support for the implementation of local forest restauration projects.

2. Materials and Methods

2.1. Study Area

The study area was located in Taizicheng, Chongli District, Zhangjiakou City, Hebei Province (Figure 1), which was one of the core competition areas in Zhangjiakou for the 2022 Winter Olympics, between 115°24′~115°30′ E longitude and 40°52′ N~40°58′ N latitude. The forest coverage of Chongli District in 2017 was 57.9%. At present, the forest coverage has increased to 67%. The greening rate of the core competition area where the research area is located has reached 80% [22]. The area is mostly mountainous, with an altitude between 1564 and 2181 m.a.s.l, and a total area of 5340.5 ha. The area of forestland and open forestland totals 1676.4 ha. The climate is continental monsoon and, due to the geographical location and topography, the winter winds are strong. Additionally, the spring temperature rises quickly but with large fluctuations. The frost period is late

with a minimum temperature of -25.8 °C. The maximum temperature is 35.7 °C with an average summer temperature of 19 °C, and an average winter temperature of -12 °C. The annual average precipitation is 488 mm, and most of it falls from June to September, which represents about 80% of the annual precipitation, making rest of the months during the year rather dry [23,24]. The soil type is mainly brown soil, with a little tidal soil and coarse bone soil. The main tree species are *Betula platyphylla* S., *Larix gmelinii* var. *principisrupprechtii* (Mayr) Pilg., *Ulmus pumila* L., *Populus davidiana* Dode, and *Prunus sibirica* L. The shrubs are mainly *Rhamnus parvifolia* Bunge, *Rosa davurica* Pall., *Corylus mandshurica* Maxim., and *Zabelia biflora* (Turcz.) Makino.

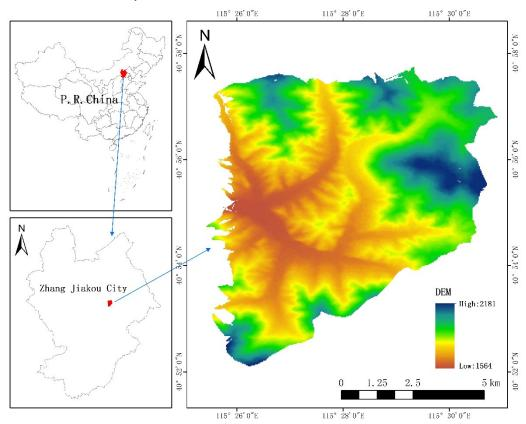


Figure 1. Location of the study area Chongli District, Zhangjiakou City in Hebei Province.

2.2. Data Source and Description

We used the surrounding and open woodland of Taizicheng in Chongli District of Zhangjiakou as an experimental study area. The subcompartment is mainly used as a managerial unit in the forest management planning inventory (FMPI) [25]. The 2017 database of forest inventory of Chongli Taizicheng region was provided by the Zhangjiakou Forestry Bureau. These data included information on 428 subcompartments on forest and open woodland in the study area, including the location, plot number, plot type, plot area, land tenure, land use type, vegetation type, elevation, soil type, slope gradient, soil thickness, slope aspect, tree species (group), dominant tree species, origin, age, age class, canopy density, mean tree height, mean diameter at breast height (mean DBH), vegetable coverage, stand density, stand volume, naturalness, and community structure.

The mountain forest quality was assessed by using three criteria, namely stand structure, site conditions, and landscape aesthetics, including canopy density, mean tree height, mean DBH, vegetation coverage, and eight other assessment indices in the alternative layer, as shown in Figure 2. Our indices were derived from the literature [12,14,15,26–30]. According to our objectives, we modified some of the indices and designed a method for a mountain forest quality assessment index system (Figure 2).

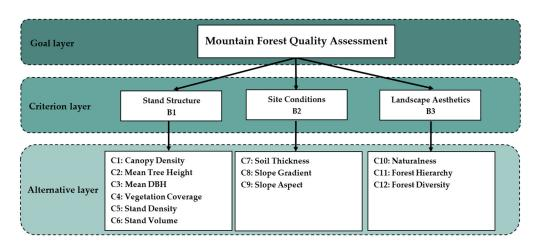


Figure 2. Methodology, including an index system of mountain forest quality assessment.

2.3. Methods

The calculation of the mountain forest quality score (goal layer) consisted of three consecutive steps. Firstly, the assessment weight index of the alternative layer was jointly determined by two methods, namely analytic hierarchy process (AHP) and Entropy Method. The combined weight of the alternative layer was determined by multiplier synthesis normalization, and the final weight of the criterion layer was obtained by adding the combined weight of the alternative layer. Secondly, index assessment scores of the alternative layer were determined. Thirdly, each assessment weight index was multiplied with the index assessment score (alternative layer) in matched pairs for every subcompartment, and then by adding them together to obtain a forest quality score (goal layer) for each subcompartment.

2.3.1. Analytic Hierarchy Process

The AHP [30–32] is a subjective weighting method. Its basic principle is to simplify complex problems through a layer-by-layer approach by dividing the objectives into clear and reasonable levels, according to internal correlation and an index hierarchy. We received 170 questionnaires from forest experts and students, who rated each indicator in the evaluation system (Figure 2) on a scale from 1–9 (Table 1) based on importance. All scores for each index were averaged to determine a matrix P for pairwise comparison of assessments for analyses of relative importance and consistency [33–35].

Relationship	Specific Interpretation
1	Indicates that the two factors have the same importance.
3	Indicates that the former is slightly more important than the latter.
5	Indicates that the former is obviously more important than the latter.
7	Indicates that the former is strongly more important than the latter.
9	Indicates that the former is extremely more important than the latter.
2, 4, 6, 8	Indicates that an intermediate value of the above adjacent judgment.
Reciprocal	If the importance ratio of factor <i>i</i> to factor <i>j</i> is <i>aij</i> , then the importance ratio of factor <i>j</i> to <i>i</i> is $aji = 1/aij$.

Table 1. Descriptive specific interpretation of relationships in the P matrix.

The specific steps in determining the weight by the AHP were: after constructing the matrix P, calculate the maximum eigenvalue λ_{max} and eigenvector $W = [w_1 w_2 \dots w_n]^T$ of matrix P, and then normalize W to determine the weight w'_i .

2.3.2. Entropy Method

Entropy is a measure of disorder in information theory, and information is a measure of system order. Their absolute values are equal, and their sign directions are opposite. The entropy weight method determines the weight in the objective weighting method. Its essence is to determine the objective weight by using the variability of the index. Information entropy represents the measurement of uncertainty. The smaller the information entropy, the greater the weight. Similarly, the weight of each assessment index is determined by constructing the index judgment matrix.

The specific steps of the entropy method to determine the weight are the following, given that m is the assessment index and n is assessment objects, and the original matrix is [36,37]:

$$X = \begin{bmatrix} x_{11} & \cdots & x_{1n} \\ \vdots & \ddots & \vdots \\ x_{m1} & \cdots & x_{mn} \end{bmatrix}$$
(1)

Because the measurement units of various indices are not uniform when calculating the weights, the original matrix needs to be standardized. The assessment indices are generally divided into two types, positive and negative indices. The specific standardizing formulas for different types of indices are:

positive indices:

$$r_{ij} = \frac{x_{ij} - \min_{j} \{x_{ij}\}}{\max_{j} \{x_{ij}\} - \min_{j} \{x_{ij}\}}$$
(2)

negative indices:

$$r_{ij} = \frac{\max_{j} \{x_{ij}\} - x_{ij}}{\max_{j} \{x_{ij}\} - \min_{j} \{x_{ij}\}}$$
(3)

After standardization, $R = (r_{ij})_{m \times n}$ is the standard value of the *j*-th assessment object for the *i*-th assessment index, and $r_{ij} \in [0, 1]$. The entropy of the *i*-th assessment index is defined as:

$$H_{i} = -\frac{1}{\ln n} \sum_{j=1}^{n} f_{ij} \ln f_{ij}$$
(4)

where $i = 1, 2 \dots m, j = 1, 2 \dots n$. $f_{ij} = \frac{r_{ij}}{\sum_{j=1}^{n} r_{ij}}$. When $f_{ij} = 0$, let $f_{ij} \ln f_{ij} = 0$.

The weight of entropy of the *i*-th assessment index $w_i^{"}$ is defined as:

$$w_i'' = \frac{1 - H_i}{n - \sum_{i=1}^m H_i} (i = 1, 2, \dots m)$$
(5)

where $0 \le w_i^{"} \le 1$, satisfy the condition $\sum_{i=1}^m w_i^{"} = 1$.

2.3.3. Determination of Final Weight

To determine final weighs, we used the multiplier synthesis normalization:

$$w_i = \frac{w'_i w''_i}{\sum_{i=1}^n w'_i w''_i} (i = 1, 2, \dots m)$$
(6)

Through the above steps, we obtained the weight of each index, the combined weight of each index, and the weight of each criterion layer in the mountain forest quality assessment based on AHP and entropy method. Finally, the combined weight of each criterion layer was determined by adding the index weights for all layers.

2.3.4. Determination of Index Assessment Scores

To follow the principle that the assessment criteria should be simple and transparent [38], two schemes were adopted for determining the score of each index. One was to adopt the original assessment index of the existing standard. The second, for the quantitative indices without assessment criteria, the sample range, sample mean, and sample standard deviation were combined with the results of near-natural forests to divide each index into grade thresholds and to assign assessment scores. The classification and assessment scores of the specific indices are shown in Table 2. It should be noted that when assigning the index assessment scores of slope aspect, it was necessary to combine the type of tree species. Slope aspect has a greater impact on plant growth. According to recent field investigations, the dominant tree species of a study area are distributed on both shady and sunny slopes, *Prunus sibirica* grows better on sunny slopes than on shady slopes, while *Betula platyphylla*, *Larix principis-rupprechtii*, *Populus davidiana*, and *Ulmus pumila* L. grow better on shady slopes.

Index	Classification	Assessment Score
	<0.3	0
Canopy density	0.3–0.5	1
C1	0.5–0.7	2
	≥ 0.7	3
	<5.0	0
Mean DBH	5.0-10.0	1
C2	10.0–15.0	2
	≥ 15.0	3
	<3.0	0
Mean tree height	3.0-6.0	1
C3 Ũ	6.0–9.0	2
	\geq 9.0	3
N/	<25	0
Vegetation	25–50	1
coverage	50–75	2
C4	≥75	3
	<450	0
Stand density	450–900	1
C5	900–1350	2
	\geq 1350	3
	<45	0
Stand volume	45–90	1
C6	90–135	2
	\geq 135	3
Coil this langes	<20	1
Soil thickness	20-45	2
C7	$\geq \! 45$	3
	<5° Flat slope	3
Slope gradient	5–15° Gentle slope	2
C8	15–25° Slope	1
	$\geq 25^{\circ}$ Steep slope	0
	Sunny slope (including southwest slope and south slope)	0
Slope aspect	Half sunny slope (including west slope and southeast slope)	1
¹ C9 ¹	Half shady slope (including northwest slope and east slope)	2
	Shady slope (including north slope and northeast slope)	3

Table 2. Division and assessment score of each index.

Table 2	2. Cont.
---------	-----------------

Index	Classification	Assessment Score
	The natural habitat is destroyed, the original structure does no longer exist, and the landscape quality is very poor.	0
Naturalness	Severely damaged, habitat degradation, poor landscape quality	1
C10	Minor disturbance and destruction, the habitat is basically intact, and the landscape quality is good.	2
	Rarely disturbed by human beings, landscape quality is good, the habitat and vegetation growth conditions are intact.	3
	Sparse forest and grassland are covered with very few tree species, with poor natural renewal ability.	0
	Single structure, some layers have multiple layer groups or no layer groups, and less capability of natural regeneration.	1
Forest hierarchy C11	The layer of arbor–shrub structure or arbor–grass structure or shrub–grass structure is not rich, and the natural regeneration ability is slightly better.	2
	The ground cover structure of trees, shrubs, and grass makes full use of environmental resources, and each layer has its own layer group, which is rich in layers, and a good natural renewal ability.	3
	There are few types of communities, neither abundant forests nor good ornamental value.	0
	There are a few types of communities, and the forest's appearance and ornamental value are relatively ordinary.	1
Forest diversity C12	There are different community types, such as broad-leaved or coniferous, deciduous, or evergreen, etc., with rich forests and good ornamental value.	2
	There are different community types, such as broad-leaved, coniferous, deciduous, evergreen, etc., with abundant forests and great ornamental value.	3

2.3.5. Mountain Forest Quality Assessment Model

The combined weight of each assessment index w_i and the individual index assessment y_i of the forest land sub-group was calculated, and the assessment scores of the mountain forest quality in the Chongli Winter Olympic area were obtained by:

$$S = \sum_{i=1}^{m} w_i y_i \tag{7}$$

where *S* is the assessment score of the evaluated object, w_i represents the weight of each assessment index, y_i represents the assessment value of a single index, and *m* is the number of assessment indices.

In the study area, there were 428 sub-class mountain forest quality scores, which were used in Q-Q plot analysis to determine whether the score data followed a normal distribution [39,40]. As data were normally distributed, equidistant grouping was used to determine the thresholds of different mountain forest quality levels.

2.4. Selection of Tree Species, Classification, and Rehabilitation of Damaged Forests

Site conditions are important factors affecting vegetation distribution. We tried to protect the distribution of native vegetation to both consider ecological benefits and landscape effects. This meant that we could propose suitable tree species configurations based on slope aspect, slope gradient, and elevation. The slope gradient was divided into two parts: gentle slope (<15°), and steep slope ($\geq 25^\circ$). The elevation was divided into four parts: 1500–1700, 1700–1900, 1900–2050, and above 2050 m. The aspect was divided into sunny

(including south, southwest, west, and northwest slope) and shady slopes (including north, southeast, east, and northeast slopes).

Firstly, we divided the damaged forest types into five categories: *Betula platyphylla*, *Populus davidiana*, *Ulmus pumila*, *Prunus sibirica*, and *Larix principis-rupprechtii*, according to the composition of dominant tree species in the sub-class data of the forest resource survey. Then, according to canopy density, age composition, distribution of subalpine meadow area (about 2050 m a.m.s.l), and landscape effect, the damaged forests were divided into five types (Table 3): over-dense forest, over-sparse forest, degraded forest, inappropriate tree species, and inferior landscape forest. Based on the characteristics of the different types of damaged forests, rehabilitation suggestions were put forward.

Code	Type of Damaged Forest	Specific Interpretation
1	Over-dense forest	Stands with a canopy density ≥ 0.8 , mainly including young stands.
2	Over-sparse forest	Stands with canopy density <0.3, including young stands without canopy formation.
3	Degraded forest	Stands with advanced or accelerated physiological decline, resulting in tree die-back, poor growth and regeneration, reduced stability, and degradation of the forest ecosystem.
4	Inappropriate tree species	Stands that are against the principle of a suitable place and suitable tree, which refers to the selection of suitable tree species for afforestation according to the type of site conditions (altitude, slope, slope aspect, soil thickness, and other natural factors) of the afforestation, so as to unify the site conditions of the afforestation area with ecological habits of the selected tree species.
5	Inferior landscape forest	Intermediate and young forest stands with a canopy density of 0.3–0.7, single tree species, declining forest phase, few vegetation color levels, obscure seasonal phase, and poor landscape quality.

Table 3. Types and specific interpretation of damaged forests.

3. Results

3.1. Assessment Index Weights

The combined weight of the mountain forest quality assessment indices was calculated using multiplication synthesis normalization according to Table 4. In the alternative layer, the degree of influence of each index on the quality of mountain forests in descending order was as follows: slope aspect (19.5%) > naturalness (18.9%) > vegetation coverage (12.1%) > forest diversity (9.7%) > soil thickness (8.5%) > forest level (8.1%) > stand volume (7.6%) > canopy density (3.8%) > mean DBH (3.8%) > stand density (3.7%) > slope gradient (2.3%) > mean tree height (2.0%). For the criterion layer, landscape aesthetics had the greatest impact on the quality of mountain forests, with a contribution rate of 36.7%, followed by forest stand structures with 33.0%, and site conditions, with 30.2%. Therefore, the vegetation coverage for the forest stand structure, slope aspect for site conditions, and naturalness for the landscape aesthetics will have a great impact on the quality of mountain forests.

				Weight			
Criterion Layer	Final Weight	Alternative Layer	AHP	Entropy Method	Combination Weight	Total Rank	
		Canopy density C1	0.0607	0.0534	0.0382	8	
		Mean DBH C2	0.0547	0.0592	0.0381	9	
Stand structure	0.3303	Mean tree height C3	0.0524	0.0331	0.0204	12	
B1	0.3303	Vegetation coverage C4	0.0598	0.1713	0.1208	3	
		Stand density C5	0.0584	0.0539	0.0371	10	
		Stand volume C6	0.0590	0.1089	0.0756	7	
	0.3024	Soil thickness C7	0.1180	0.0614	0.0853	5	
Site conditions B2		Slope gradient C8	0.1070	0.0179	0.0226	11	
		Slope aspect C9	0.1133	0.1457	0.1945	1	
		Naturalness C10	0.1057	0.1516	0.1889	2	
Landscape aesthetics	0.3673	Forest hierarchy C11	0.1052	0.0657	0.0814	6	
B3		Forest diversity C12	0.1057	0.0779	0.0970	4	

Table 4. Division and assessment score of each index.

3.2. Quality Assessment and Distribution Characteristics of Mountain Forests

The application of QQ plots was used to test the probability distribution of the forest quality assessment scores of each sub-class. The results (Figure 3) showed that the mountain forest quality assessment scores of the study area obey the normal distribution. Therefore, we adopted normal equidistant groupings. The method divides the mountain forest quality assessment scores into four groups, namely (0.00, 0.68), (0.68, 1.23), (1.23, 1.78) and (1.78, 3.00) (Table 4). There were 26 smaller classes with a score of $Q \ge 1.78$, which were of a high quality, indicated by grade I; 180 small classes with a score $Q \ge 1.23$ and Q < 1.78, accounted for 46.6%, and were of average quality, indicated by grade II; 192 small classes with score $Q \ge 1.23$ and Q < 1.78 indicated by grade III; and 33 small classes with score Q < 0.68 indicated by grade IV.

Figure 4 shows the distribution of forest quality of each subcompartment. High-quality stands are concentrated to small areas. Stands with average quality are mainly distributed in the northeast and southwest of the study area. Stands with low quality are spatially scattered. Inferior quality stands are concentrated to the eastern part of the study area.

Table 5 shows that 48.1% of the subcompartments (area accounts for 54.5%) in the study area have good forest quality, while areas with poor and inferior grades account for 51.9% of the total number of subcompartments (area accounts for 45.5%). The overall quality of mountain forests is poor, which was basically in line with the visual survey. The mountain forests in the two grade areas (grade III and grade IV) are decaying, due to several problems that need rehabilitation.

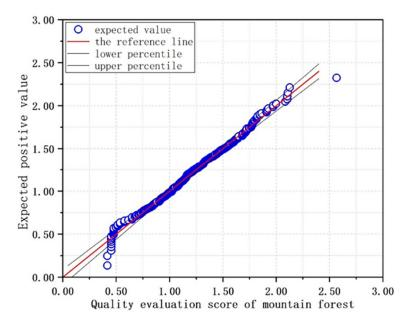


Figure 3. Normal QQ plot of mountain forest quality assessment scores.

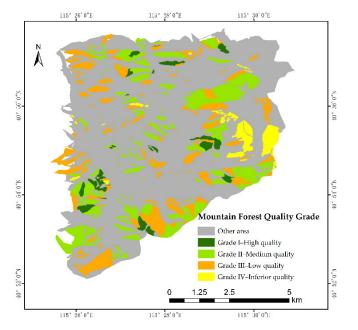


Figure 4. Distribution of mountain forest quality assessment grades.

Table 5. Summary of mountain forest quality assessment.

Assessment Grade	Range of Assessment Values Q	Number of Subcompartments	Area (ha)	Assessment Result
Grade I	$Q \ge 1.78$	26	130.5	High quality
Grade II	$1.23 \le Q < 1.78$	180	782.5	Medium quality
Grade III	$0.68 \le Q < 1.23$	189	614.8	Low quality
Grade IV	Q < 0.68	33	148.7	Inferior quality

3.3. Optimize Tree Species Allocation

Native tree species and the basic ecological characteristics of damaged areas were obtained based on elevation, slope aspect, and slope gradient (Table 6). There was no damaged forest for some site types, and actual tree species configurations were designed for

19 site conditions. Trees and shrubs were not suggested for subalpine meadow areas above 2050 m. The results are presented in Table 6. Results indicate that the main types of damaged forests with an area greater than 10% were shady slope and steep slope at 1700–1900 m (28.1%), sunny slope and steep slope at 1700–1900 m (20.1%), sunny slope and steep slope at 1900–2050 m (17.3%), and shady slope and steep slope at 1900–2050 m (11.1%) altitude. The area distribution of damaged forests on sunny slopes (50.2%) was slightly larger than that on shady slopes (49.8%). With the increase in altitude, the distributed damaged forest area showed a trend of increasing first and then decreasing, that is 1700–1900 m (54.5%) > 1900–2050 m (30.2%) > above 2050 m (8%) > 1500–1700 m (7.3%). In terms of the slope, the damaged forest area distributed on gentle slopes (11.9%) was much smaller than that on slopes and steep slopes (88.1%). The main topographic features of damaged forests with an area greater than 50% to the area in each site condition were: areas above 2050 m (100%) > 1500–1700 m with a sunny gentle slope (78.3%) > 1900–2050 m with a shady gentle slope (62.0%).

On sunny gentle slopes, the suggested tree species configuration was evergreen coniferous and flowering shrub forest of *Pinus sylvestris* var. *mongolica* Litv., *Prunus davidiana* Franch., *Ulmus pumila 'Jinye'*, mixed broadleaf–conifer forest of *Populus davidiana*, *Betula platyphylla*, *Pinus sylvestris* var. *mongolica*, evergreen coniferous forest of *Larix principisrupprechtii*, and *Pinus sylvestris* var. *mongolica*. As altitude increased, species configuration was reduced to a mix of *Betula platyphylla*, *Larix principis-rupprechtii*, and *Pinus sylvestris* var. *mongolica*.

On sunny slope and steep slopes, the suggested tree species configuration was evergreen coniferous and flowering shrubs of *Pinus sylvestris* var. *mongolica*, *Prunus sibirica*, *Ulmus pumila 'Jinye'*, *Amygdalus davidiana*, *Prunus triloba* Lindl., *Spiraea salicifolia* L., mixed broadleaf–conifer forest of *Betula platyphylla*, *Pinus sylvestris var. mongolica*, *Larix principisrupprechtii*, and *Quercus mongolica* Fischer ex Turcz., as well as *Larix principis-rupprechtii*, and *Pinus sylvestris var. mongolica*. With increasing elevation and slope gradient, shrubs that were suitable (*Spiraea* and *Ostryopsis davidiana* Decne.) for growing on sunny slopes were added to the tree species configuration.

On shady gentle slopes, the suggested main species was modified with *Picea asperata*. Tree species configuration was mixed broadleaf–conifer forest of *Populus davidiana* and *Picea asperata*, *Betula platyphylla*, *Picea asperata*, *Ulmus pumila*, and *Larix princi-pis-rupprechtii*, and coniferous forest of *Larix principis-rupprechtii* with *Picea asperata*.

On the shady slope and steep slopes, the suggested tree species configuration was the shrubs of *Prunus sibirica*, *Corylus mandshurica* Maxim., *Rosa davurica* Pall., *Zabelia biflora*, *Rhamnus parvifolia*, a mixed broadleaf–conifer forest of *Betula platyphylla* and *Picea asperata*, coniferous forest of *Larixprincipis-rupprechtii*, and *Picea asperata*. Similarly, with the increase in elevation and slope gradient, shrubs such as *Corylus mandshurica* that are suitable for shady slope growth were added to the tree species configuration.

3.4. Analysis of Classification and Modification Measures

Not only is a good configuration of tree species needed, but also forest management is a necessary condition for successful afforestation. In the damaged forest region (mountain forest quality evaluation was grade III or grade IV), we divided damaged forests into 18 types depending on their initial classification. The area percentage and distribution are shown in Figure 5. The main alternative layer indices leading to damaged forest and suggested modification measures are shown in Table 7.

Aspect and Slope Gradient	Elevation	AP ¹	AP ²	Native Dominant Species	Forest Type	Configuration of Tree Species
				– Populus davidiana Betula platyphylla Larix principis-rupprechtii –	Evergreen coniferous forest	Larix principis-rupprechtii + Pinus sylvestris var. mongolica
	1500–1700 m	0.2%	57.3%		Mixed broadleaf-conifer forest	Betula platyphylla + Pinus sylvestris var. Mongolica Populus davidiana + Pinus sylvestris var. mongolica
					Evergreen coniferous and flowering shrub forest	Pinus sylvestris var. mongolica + Amygdalus davidiana + Ulmus pumila 'Jinye'
On sunny gentle slope	1700 1000	2.2%	41 = 0/	Betula platyphylla	Evergreen coniferous forest	Larix principis-rupprechtii + Pinus sylvestris var. mongolica
	1700–1900 m	3.3%	41.7%	Larix principis-rupprechtii	Mixed broadleaf-conifer forest	Betula platyphylla + Pinus sylvestris var. mongolica
	1900–2050 m	0.4%	32.6%	Larix principis-rupprechtii	Evergreen coniferous forest	Larix principis-rupprechtii + Pinus sylvestris var. mongolica
	Above 2050 m	1.9%	100%	Betula platyphylla Larix principis-rupprechtii	Subalpine meadow	-
	1500–1700 m			 Larix principis-rupprechtii Prunus sibirica Betula platyphylla	Flowering shrub forest	Prunus sibirica+ Pinus sylvestris var. mongolica + Ulmus pumila 'Jinye'
					Mixed broadleaf-conifer forest	Betula platyphylla + Pinus sylvestris var. mongolica Larix principis-rupprechtii + Quercus mongolica
					Deciduous broad-leaved forest	Betula platyphylla
			25.6%		Deciduous broad–leaved and shrub forest	Betula platyphylla + Spiraea + Ostryopsis davidiana
On sunny-slope &				-	Coniferous and shrub forest	Larix principis-rupprechtii + Spiraea + Ostryopsis davidiana
steep slope				-	Shrubbery	Prunus sibirica+ Ostryopsis davidiana
					Evergreen coniferous forest	Pinus sylvestris var. mongolica + Pinus sylvestris var. mongolica
				Larix principis-rupprechtii	Flowering shrub forest	Prunus sibirica +Amygdalus davidiana + Prunus triloba + Ulmus pumila 'Jinye'
	1700–1900 m			Betula platyphylla Prunus sibirica	Mixed broadleaf-conifer forest	Betula platyphylla + Pinus sylvestris var. mongolica Larix principis-rupprechtii + Quercus mongolica
					Evergreen coniferous forest	Larix principis-rupprechtii + Pinus sylvestris var. mongolica

 Table 6. Suggested tree species configurations under different site conditions.

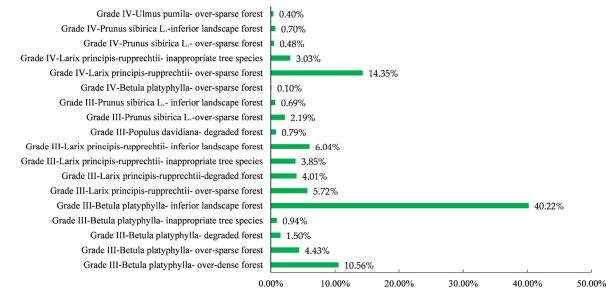
	lable 6. Cont.							
Aspect and Slope Gradient	Elevation	AP ¹	AP ²	Native Dominant Species	Forest Type	Configuration of Tree Species		
					Deciduous broad-leaved and shrub forest	Betula platyphylla + Spiraea +Ostryopsis davidiana		
				-	Coniferous and shrub forest	Larix principis-rupprechtii + Spiraea + Ostryopsis davidiana		
					Evergreen coniferous forest	Larix principis-rupprechtii + Pinus sylvestris var. mongolica		
				Betula platyphylla	Mixed broadleaf-conifer forest	Betula platyphylla + Pinus sylvestris var. mongolica		
	1900–2050 m	17.3%	49.2%	Larix principis-rupprechtii	Coniferous and shrub forest	Larix principis-rupprechtii + Spiraea + Ostryopsis davidian		
					Deciduous broad-leaved and shrub forest	Betula platyphylla +Spiraea + Ostryopsis davidiana		
	Above 2050 m	6.0%	100%	Larix principis-rupprechtii	Subalpine meadow	-		
			78.3%			Populus davidiana	Mixed broadleaf-conifer forest	Populus davidiana + Picea asperata
	1500–1700 m	1.7%		Larix principis-rupprechtii Betula platyphylla	Evergreen coniferous forest	Larix principis-rupprechtii + Picea asperata		
					Mixed broadleaf-conifer forest	Betula platyphylla + Picea asperata		
On shady gentle slope	1700–1900 m	3.0%	33.4%	Ulmus pumila Betula platyphylla	Mixed broadleaf-conifer forest	Ulmus pumila + Larix principis-rupprechtii + Picea asperata Betula platyphylla + Picea asperata		
	1900–2050 m	1.4%	2.3%	Betula platyphylla	Mixed broadleaf-conifer forest	Betula platyphylla + Picea asperata		
	Above 2050 m	-	-	-	-	-		
				Prunus sibirica	Shrubbery	Prunus sibirica + Corylus mandshurica + Rosa davurica +Zabelia biflora +Rhamnus parvifolia		
	1500–1700 m	4.4%	43.9%	Betula platyphylla Larix principis-rupprechtii	Mixed broadleaf-conifer forest	Betula platyphylla + Picea asperata		
					Coniferous forest	Larix principis-rupprechtii+ Picea asperata		
On shady-slope & steep slope		Betula vlatyphylla	Betula platyphylla	Shrubbery	Prunus sibirica + Corylus mandshurica + Rosa davurica + Zabelia biflora +Rhamnus parvifolia			
	1700–1900 m	28.1%	41.5%	Larix principis-rupprechtii Populus davidiana	Coniferous forest	(Larix principis-rupprechtii+ Picea asperata)		
				Populus duotatana Prunus sibirica	Deciduous broad-leaved forest	Betula platyphylla		
				-	Mixed broadleaf-conifer forest	Betula platyphylla+ Picea asperata		

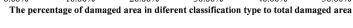
Table 6. Cont.

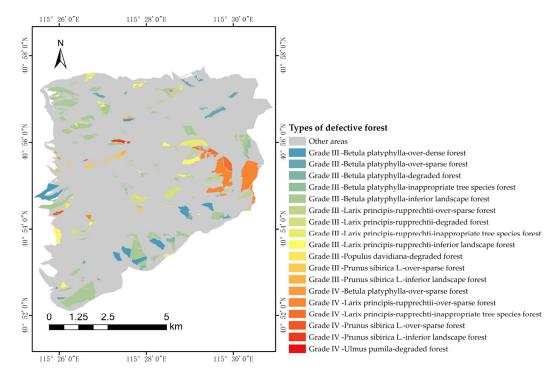
	Table 6. Cont.					
Aspect and Slope Gradient	Elevation	AP ¹	AP ²	Native Dominant Species	Forest Type	Configuration of Tree Species
					Deciduous broad-leaved and shrub forest	Betula platyphylla+ Rosa davurica/ +Zabelia biflora + Rhamnus parvifolia
				Coniferous forest	Larix principis-rupprechtii+ Picea asperata	
				Mixed broadleaf-conifer forest	Betula platyphylla + Picea asperata	
	1900–2050 m	11.1%	62.0%	Betula platyphylla Larix principis-rupprechtii	Coniferous and shrub forest	Larix principis-rupprechtii + Rosa davurica + Corylus mandshurica
				-	Shrubbery	Rosa davurica + Corylus mandshurica
	Above 2050 m	0.1%	100%	Betula platyphylla	Subalpine meadow	-

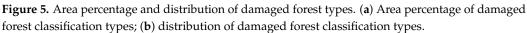
AP¹: Area percentage of total damaged areas. AP²: Area percentage of land area of forestland and open forestland under each site condition.

(a)









In the damaged forest areas, the canopy density in the over-dense forest was not less than 0.8, including natural *Betula platyphylla* forests (grade III). They accounted for 10.6% of the total area of the damaged forest and were mainly distributed in the southeast parts. The *Betula platyphylla* damaged forest was naturally sprouted or sprouting after being destroyed. The main indices affecting over-dense forest quality were vegetation coverage, stand volume, large slope gradient, unsuitable slope aspect, and less capability of forest hierarchy. We noticed that the age composition of *Betula platyphylla* damaged forests was mainly young and middle-aged trees, and the overall canopy was orderly, with a high density. However, there were many suppressed trees and stubs in the interior, with poor light penetration and crowding under the canopy, which affected the normal growth of trees. When carrying out forest restoration, we should adhere to the principle



of giving priority to artificial regeneration, supplemented by the artificial promotion of natural regeneration. Thus, the over-dense forests of *Betula platyphylla* were subjected to thinning measures and a small number of gaps were formed to facilitate the natural regeneration of *Betula platyphylla* forests. Certainly, weeding is essential for young forests in the first 3 years.

Modification Assessment Main Alternative Layer Indices **Dominant Species Classification Type** Measures Grade Leading to Damaged Forest High canopy density, but low vegetation coverage and stand Dense stand Grade III volume, large slope gradient, and Thinning unsuitable slope aspect, and less capability of forest hierarchy Low canopy density, vegetation coverage, stand density and stand Grade III volume, unsuitable slope aspect, less Replanting capability of forest hierarchy, but good soil thickness Over-sparse forest Low canopy density, vegetation coverage, stand density and stand Replanting, setting Grade IV volume, less capability of forest closed areas Natural forest of hierarchy and poor site conditions Betula platyphylla Approaching or already near-mature, mature stage, low vegetation coverage, Selection cutting, Degraded forest Grade III stand volume, unsuitable slope aspect, replanting and less capability of forest hierarchy Belonging to subalpine meadow areas, Inappropriate not suitable for tree species, low Reserving native Grade III trees, fertilization tree species canopy density, vegetation coverage, unsuitable slope aspect Mostly pure forest, low vegetation Inferior coverage, stand volume, less Replanting, Grade III landscape forest capability of forest hierarchy tending measures and diversity, Low canopy density, vegetation Grade III coverage, less capability of forest Replanting hierarchy and unsuitable slope aspect Low canopy density and stand Over-sparse forest volume, short tree and small mean Replanting, setting Grade IV closed areas DBH, unsuitable slope aspect, and poor forest hierarchy and diversity Approaching or already near-mature, mature stage, low vegetation coverage Selection Grade III Degraded forest Larix and stand volume, and less capability cutting, replanting principis-rupprechtii of forest hierarchy Plantation Belonging to subalpine meadow areas, not suitable for tree species, low Reserving native Grade III canopy density, vegetation coverage, trees, fertilization stand volume, and poor Inappropriate forest hierarchy tree species Belonging to subalpine meadow areas, not suitable for tree species, Low Fertilization, sowing Grade IV canopy density and stand volume, grass, setting short tree and small mean DBH, and closed areas poor forest hierarchy and diversity

 Table 7. Modification measures for different types of damaged forests.

Dominant Species	Classification Type	Assessment Grade	Main Alternative Layer Indices Leading to Damaged Forest	Modification Measures
	Inferior landscape forest	Grade III	Mostly pure forest, low vegetation coverage and stand volume, and less capability of forest hierarchy and diversity	Replanting, tending measures
Populus davidiana Plantation	Degraded forest	Grade III	Approaching or already near-mature, mature stage, low vegetation coverage and stand volume, and less capability of forest hierarchy	Selection cutting, reforestation
	Our contract for a format	Grade III	Low canopy density and stand volume, short tree and small mean DBH, and poor forest hierarchy and diversity	Replanting
Natural forest of Prunus sibirica	Over-sparse forest	Grade IV	Low canopy density and stand volume, short tree and small MEAN DBH, unsuitable slope aspect, and less capability of forest hierarchy and diversity	Replanting, setting closed areas
Frunus sioricu –	Inferior	Grade III	Mostly pure forest, short tree and small mean DBH, low stand volume, and poor forest hierarchy and diversity	Replanting, tending measures
	landscape forest	Grade IV	Mostly pure forest, short tree and small mean DBH, low stand volume, unsuitable slope aspect, and poor forest hierarchy and diversity	Replanting, setting closed areas
Natural forest of Ulmus pumila	Over-sparse forest	Grade IV	Low canopy density, vegetation coverage, stand density and stand volume, and unsuitable slope aspect	Replanting, setting closed areas

 Table 7. Cont.

The canopy density in over-sparse forests was less than 0.3, mainly including naturally sprouted Betula platyphylla (grade III 5.7% and grade IV 14.4%) and Larix principis-rupprechtii plantations (grade III 4.4% and grade IV 0.1%), Prunus sibirica forests (grade III 2.2% and grade IV 0.6%), and Ulmus pumila forest (grade IV 0.40%). Grade III Betula platyphylla forests were mainly distributed in the northern area and the grade IV Betula platyphylla forests occurred along southeast bands. Grade III Larix principis-rupprechtii plantations were distributed in the eastern part and grade IV trees were massively distributed in the east. The grade III Prunus sibirica forests were in the west parts and grade IV Prunus sibirica forests were scattered in the west, and grade IV Ulmus pumila forests concentrated in the northeast corner. The main indices affecting over-sparse forest quality were poor canopy density, vegetation coverage, stand density and stand volume, unsuitable slope aspect, less capability of forest hierarchy, and diversity. There are two main reasons for the formation of over-sparse forests in the study area. One is the poor natural conditions, the slow growth of trees, and difficulty in natural regeneration. The other is human factors, such as the initiation of Betula platyphylla, formed by multiple man-made felling, and Larix principisrupprechtii forests, formed by artificial sparse afforestation. For the natural forests of Betula platyphylla, Larix principis-rupprechtii plantations, and Prunus sibirica forests, Ulmus pumila of grade III and grade IV were replanted with evergreen conifer species (Pinus sylvestris var. mongolica or Picea asperata) or shrubs. Before replanting, site preparation was required, such as clearing the ground, digging out dead tree roots, and removing movable obstacles. Additionally, we kept or removed some trees and set closed areas for the Betula platyphylla forest and Prunus sibirica forests of grade IV above 2050 m.

In the study area, most of the degraded forests were planted in the 1970s–80s, mainly being *Populus davidiana* plantations (grade III 0.8%) and *Larix principis-rupprechtii* plantations (grade III 4.0%), as well as a small number in the 1950s–60s of natural *Betula platyphylla* (grade III 1.5%); grade III *Betula platyphylla* forests were scattered in the southeastern part, grade III *Larix principis-rupprechtii* concentrated in the south-central part, and *Populus davidiana* forests were scattered throughout the central and western parts. The main indices affecting degraded forest quality were low vegetation coverage, stand volume, unsuitable slope aspect, and less capability of forest hierarchy. Forest stands have gradually entered the stage of near-mature, mature, and over-mature, and the phenomenon of poor growth, decline in physiological functions, and forest stand degradation has appeared. Thus, management measures are needed in these areas. For the *Betula platyphylla* forests, *Larix principis-rupprechtii* plantations, and *Populus davidiana* plantations of grade III, we suggested artificially assisted restoration measures of selective cutting, and replanting native evergreen conifer species to create a mixed forest with better regeneration ability.

Inappropriate tree species mainly refer to the tree species that are distributed in subalpine meadow areas above 2050 m. Meadow vegetation is naturally distributed in this area, with species such as *Potentilla chinensis* Ser., *Thalictrum aquilegiifolium* var. *sibiricum* Regel & Tiling, *Geranium wilfordii* Maxim., *Aconitum sinomontanum* Nakai, *Artemisia selengensis* Turcz. ex Besser, *Cyperaceae* Juss., *Poa annua* L. et al., natural *Betula platyphylla* forests (grade III 0.9%) and *Larix principis-rupprechtii* plantations (grade III 3.9% and grade IV 3.0%) being not suitable. Grade III *Betula platyphylla* forests are distributed in the eastern part, grade III *Larix principis-rupprechtii* plantations in the northern part, and grade IV in the eastern part. The climate is cold and windy, which is not favorable to forest growth. Thus, this area is unsuitable for afforestation. The main indices affecting inappropriate tree species' quality were low vegetation coverage, stand volume, unsuitable slope aspect, and less capability of forest hierarchy. Here, we suggested native trees and fertilization to enrich the soil for the forests of grade III. As for the *Larix principis-rupprechtii* plantations of grade IV, we recommended sowing grass in closed areas.

The canopy density in the inferior landscape forest is between 0.3–0.7. The inferior landscape forest was mostly in the form of pure forest, single tree species, monotonous levels, a lack of color, and poor landscape effects, and its species composition is young and mature Betula platyphylla forests (grade III 40.2%), Larix principis-rupprechtii plantations (grade III 6.0%), and *Prunus sibirica* forests (grade III 0.7% and grade IV 0.7%). Grade III Betula platyphylla forests were mainly distributed in the northwest and south, grade III Larix principis-rupprechtii plantations were irregularly spaced, grade III Prunus sibirica forests are dotting the central area, and grade IV ones were distributed in the west-central part. The main indices affecting inferior landscape forest quality were short trees and small mean DBH, low vegetation coverage and stand volume, unsuitable slope aspect, and poor forest hierarchy and diversity. For natural Betula platyphylla forests and Larix principis-rupprechtii plantations, we suggested the same measure of replanting evergreen conifer species as mentioned before, to increase the green color during winter, but we also considered a younger age composition. We made full use of the native forest of Prunus sibirica, in order to create a better spring and summer forest landscape by replanting the ornamental shrubs of Amygdalus davidiana, Ulmus pumila 'Jinye', and Prunus triloba. As mentioned before, we suggested the closing of areas of replanted forest for Prunus sibirica of grade IV.

4. Discussion

Forest quality assessment helps us to understand the state of forests and to rehabilitate damaged forests as a basis for management and rehabilitation measures [41]. This is of great significance for the analysis and management of regional forest quality. An efficient forest quality assessment method and appropriate modification measures are indispensable to ensure forest stability and sustainable development. In forest quality assessment, the main methods to determine the index weight are the Delphi method, analytic hierarchy process,

(AHP) factor analysis, principal component analysis, cluster analysis, etc. [39,42–46]. The Delphi method and AHP contain strong subjectivity, and the evaluation results fluctuate greatly, while factor analysis, principal component analysis, and cluster analysis rely on data to calculate the weights with strong objectivity and a small fluctuation of evaluation results. However, sometimes the result will be contrary to the meaning of the indicator itself. Therefore, to overcome the above-mentioned drawbacks, the method used in water quality evaluation, a combination of analytic hierarchy process and entropy weight method, was used in this study.

The weight results of the criterion layer showed that landscape aesthetics (0.37) was the most important criterion in the mountain forest quality assessment, secondly, stand structure (0.33), and finally, site condition (0.30). Considering that Chongli is the largest ski resort in China with high touristic value, we chose shrub trees with strong ornamental features such as Prunus sibirica, Amygdalus davidiana, and Prunus triloba. Previous research by Gong showed that [47] forestry experts stress far-view forest landscapes. In the forest management strategies, converting pure forest to mixed forest is a common and popular approach. Felton et al. [48] considered that mixed species stands of broad-leaved tree species and coniferous species are conducive to enhancing the aesthetic value of a stand. For example, spruce–birch mixed forest can provide a variation in forest color. Thus, we introduced evergreen tree species and seasonal change effects in our study area. The main goal of the modification of the damaged forest was to improve the low forest coverage and poor forest landscape effects, improve the level of greening, and the quality of the mountain forests. There are water conservation areas and timber forests in our study area, which are important for ecosystem services for water and soil conservation, the mitigation of soil erosion, and climate regulation. The stand structure had a great weight value, which was consistent with the natural situation of the study area, and this has a certain significance for us to realize the importance of optimizing stand structure to improve forest quality. The starting point of damaged forest rehabilitation should be to make full use of the biological characteristics of plants to resist erosion, preserve soil and water, and enhance slope stability and aesthetics in severely damaged areas [28]. In terms of site conditions, slope aspect (0.19) ranked higher in the hierarchy analysis, which might indicate that the influence of aspect, slope gradient, and other factors of tree species should be stressed during rehabilitation. Good tree species configuration and management are necessary conditions for successful afforestation [49]. In addition, forests play an important role in preventing soil erosion and landslides, and the influence of slope stability should be considered when selecting tree species [50]. Inferior quality stands were concentrated on the eastern part, which had a greater relationship with poor site conditions. The study showed that 88.1% of damaged forests were distributed on slopes and steep slopes. Due to this, we chose Ostryopsis davidiana, Corylus mandshurica, and other soil and water conservation shrub species in areas with large slopes. We selected Larix principis-rupprechtii, Quercus mongolica, and Pinus sylvestris var. mongolica that have good soil and water conservation and wind resistance function. In terms of stand structure, vegetation coverage (0.12) ranked higher in the hierarchy analysis, indicating that this factor had a great impact on forest quality [46].

Natural regeneration is a complex process [51]. Research has indicated that trees in artificial regeneration have better growth and higher vitality when compared to natural regeneration, but natural regeneration provided more choices for tree breeding selection [52]. Other researchers have argued that artificial tree planting has similar early biomass and other ecological characteristics when compared to natural regeneration, but the structural complexity of planted stands is lower [53]. The natural regeneration of forests often takes longer than artificial regeneration to meet the same goals [54]. Establishing forest restoration needs, setting clear goals, and continuously monitoring the progress of restoration efforts are key components of forests in the mountainous Chongli area and to improve the overall quality of forests. Considering the timeliness of the restoration project in the Chongli

Winter Olympic Games Area, our restoration research was more inclined to artificially promote natural regeneration and artificial afforestation, which is in line with the restoration project goals and policy requirements. Some researchers have found that the difference between natural regeneration and active management is that natural regeneration occurs in areas with better habitat conditions, while active management occurs in areas with poor conditions and difficult natural regeneration [53,55]. Thus, sometimes appropriate humanassisted forest management is beneficial for natural regeneration [51]. Properly thinning is generally thought necessary to promote forest regeneration, especially in dense forests. Thinning can create suitable conditions for understory seedlings to survive and grow, and can increase diversity [56]. Thinning not only changes soil nutrient concentrations but can enhance stand stability [57,58]. Likewise, the reduction of understory weeds may favor the survival and development of tree species. For example, selective weed control can avoid weeds competing with seedlings for nutrients, especially it is often applied in tree seedling stage [59,60]. Sunny slopes tend to spread fires more easily than shady ones [61], which may be related to the higher flammability of heliophile shrubs. In comparison, larger shrubs with well-developed foliage that grow in semi-shade environments are better at preventing fire from spreading [62]. Thus, the planting and management of understory shrubs on sunny slopes are important to delay and prevent future forest fires. Meanwhile, we should avoid large-scale changes in damaged forests. We need to consider the original vegetation, follow natural succession, and be selective with cutting, thus, building a mixed and stratified forest ecological system of different ages, realizing natural regeneration, and making the stand structure gradually become more stable; this can be used to implement modification measures based on ensuring the continuity of ecosystem processes and functioning [63,64]. Peng's research in the Baotianman National Nature Reserve shows that according to the management and protection measures of different naturalness levels, for the forest in its early stage of succession, strict enclosure measures should be taken to prevent human disturbance. Yang [65] concluded that different measures should be taken to nurture stands of different ages. Zhao et al. [66] emphasized the importance of reasonable replanting and later management and maintenance in the study of *Robinia pseudoacacia* L. plantation on the Loess Plateau. In view of this, we proposed forest renewal measures such as the closure of damaged forest and the tending and management of young forests.

Unfortunately, in this study, we could not use continuous forest inventory data, but instead adopted data from 2017 for processing, to determine the distribution area of remnant forest. In general, the mountain forest assessment methodology suggested by this study can be used to evaluate and grade mountain forest quality and to determine the distribution area of damaged forest. Our restoration measures can improve the status of damaged forest areas and improve long-term conditions. Finally, as a research prospect, the same method could be used to evaluate the future mountain forest quality of the region, and the obtained results can be compared with the results of this paper.

5. Conclusions

In the evaluation of forest quality, we should consider the forest's site conditions, stand structure, and landscape aesthetics in order to apply appropriate evaluation methods. In this study, we suggested a methodology for grading the quality of mountain forests based on the analytic hierarchy process (AHP) and entropy method. For different types of damaged forests, corresponding modification measures were proposed. The main conclusion are as follows:

(1) The AHP and entropy methods improve the forest assessment and make it more objective. The weight values of the evaluation indicators in the Chongli Winter Olympic Games area show that the slope aspect, naturalness, vegetation coverage, and forest diversity are the key factors to assess forest quality. Slope aspect was a consideration in tree species configuration and improving naturalness and vegetation coverage level were important goals of the forest restoration.

- (2) The distribution of damaged stands in the Chongli Winter Olympic Games area was different under different site conditions. The area of damaged stands was larger on sunny slopes than on shady ones; slopes and steep slopes (slope gradient $\geq 15^{\circ}$) occupied most of the area that was between 1700–1900 m.a.s.l.
- (3) Refining the type of damaged forest region can facilitate subsequent modification measures. In our restoration measures, human intervention has weakened with the decrease in mountain forest quality.
- (4) Forest diversity and aesthetics can be greatly improved by conversion from pure plantations into mixed forests and increasing tree species in aesthetic value.
- (5) The mountain forest quality evaluation system proposed in this study can be applied to other mountain forests in temperate semi-humid regions.

Author Contributions: Conceptualization, X.L., T.Y. and J.N.; Formal analysis, X.L., T.Y.; Investigation, X.L., T.Y., J.H., Z.Y. and J.N.; Methodology, X.L., T.Y. and J.N.; Visualization, X.L., T.Y., D.W. and J.H.; Funding acquisition, J.N.; Writing—original draft, X.L. and T.Y.; Writing—review & editing, X.L., T.Y., J.N., L.Z. and R.B. All authors have read and agreed to the published version of the manuscript.

Funding: This research was funded by the National Key Research and Development Program of China (No. 2019YFF030320301), the National Natural Science Foundation of China (No. 41877154), and the Business Entrusted Project of State Forestry Administration (No. 2019020013, No. 2020020060, and No. 2021020029).

Conflicts of Interest: The authors declare no conflict of interest.

References

- 1. Gu, Y.H.; Zhang, D.H. Evaluation of the provincial forest ecological security based on empirical data from five provinces. *Acta Ecol. Sin.* 2017, *37*, 6229–6239. [CrossRef]
- 2. Ding, Z.W.; Li, R.N.; O'Connor, P.; Zheng, H.; Huang, B.B.; Kong, L.Q.; Xiao, Y.; Xu, W.H.; Ouyang, Z.J. An improved quality assessment framework to better inform large-scale forest restoration management. *Ecol. Indic.* **2021**, *123*, 107370. [CrossRef]
- 3. Chen, C.; Park, T.; Wang, X.H.; Piao, S.L.; Xu, B.D.; Chaturvedi, R.K.; Fuchs, R.; Brovkin, V.; Ciais, P.; Fensholt, R.; et al. China and India lead in greening of the world through land-use management. *Nat. Sustain.* **2019**, *2*, 122–139. [CrossRef] [PubMed]
- Chazdon, R.L.; Brancalion, P.H.S.; Laestadius, L.; Bennett-Curry, A.; Buckingham, K.; Kumar, C.; Moll-Rocek, J.; Vieira, I.C.G.; Wilson, S.J. When is a forest a forest? Forest concepts and definitions in the era of forest and landscape restoration. *Ambio* 2016, 45, 538–550. [CrossRef] [PubMed]
- 5. Zhang, H.R.; Lei, X.D.; Zhang, C.Y.; Zhao, X.H.; Hu, X.F. Research on theory and technology of forest quality evaluation and precision improvement. *J. Beijing For. Univ.* **2019**, *41*, 1–18. [CrossRef]
- 6. Zhang, Y. Deforestation and Forest Transition: Theory and Evidence in China; Springer: Dordrecht, The Netherlands, 2000; pp. 41–65.
- 7. Linggok, V. Forest Rehabilitation and Restoration Project in Sabah, Malaysia. In Proceedings of the APFNet Workshop on Degraded Forest Rehabilitation and Management, Kunming, China, 12–25 July 2019.
- 8. Darsono, D. Efforts on Forest and Land Rehabilitation through the Promotion of Prospective Local Plants in Bengkulu Province. In *Joint Symposium on Tropical Studies (JSTS-19)*; Atlantis Press: Paris, France, 2021; Volume 11, pp. 104–110.
- 9. Guo, H.M. Study on Contribution of Forest Ecological Construction and Compensation Methods among Regions; Beijing Forestry University: Beijing, China, 2016; 41p.
- 10. Kang, F.Q. Analysis of forest resources in Zhangjiakou County. J. Hebei For. Sci. Technol. 2013, 2, 102–104. [CrossRef]
- 11. Kang, C.F. The effect, problems and strategy of forest construction in Zhangjiakou City. *Hebei J. For. Orchard Res.* **2007**, *4*, 363–367. [CrossRef]
- 12. Zhou, Y. Study on Low-Quality and Low-Benefit of Broad-Leaved Evergreen Forests Management Techniques in Jiangle, Fujian; Beijing Forestry University: Beijing, China, 2016; 4p.
- Li, L.H. Evaluation on Relict Water and Soil Conservation Forest in Beijing Low Mountain Area; Beijing Forestry University: Beijing, China, 2011; 1p.
- 14. Li, L.H.; Sun, S.G.; Zhu, J.Z.; Zhao, W.W. Evaluation and classification on forest for soil and water conservation in Low Mountain Area of Beijing City. *Res. Soil Water Coserv.* **2012**, *19*, 134–137.
- Li, J.P.; Fei, H.B.; Cao, X.Y.; Chen, J.; Shi, L.; Jin, H.X. Research on assessment index system of relict forest—Taking Fushou Forest Farm as an example. For. Res. Manag. 2016, 1, 78–83. [CrossRef]
- Zhong, C.H.; Yang, Q.C.; Liang, J.; Ma, H.Y. Fuzzy comprehensive evaluation with AHP and entropy methods and health risk assessment of groundwater in Yinchuan Basin, northwest China. J. Environ. Res. 2022, 204, 111956. [CrossRef]
- 17. Chen, J.; Zhang, Y.L.; Chen, Z.Y. Improving assessment of groundwater sustainability with analytic hierarchy process and information entropy method: A case study of the Hohhot Plain, China. J. Environ. Earth Sci. 2015, 73, 2353–2363. [CrossRef]

- Zhang, H.Z.; Ma, C.M.; Wang, J.S. Eco-environment condition assessment of Urban Agglomeration in the Central Plain based on AHP-Entropy method. J. Saf. Environ. Eng. 2014, 21, 87–92. [CrossRef] [PubMed]
- 19. Wang, F.P. *Ecological Level Evaluation of Xining City Based on Methods of AHP and Entropy Weight;* Qinghai Normal University: Xining, China, 2015; 5p.
- Zhao, H.L.; Yao, L.H.; Mei, G.; Liu, T.Y.; Ning, Y.S. A Fuzzy Comprehensive Evaluation Method Based on AHP and Entropy for a Landslide Susceptibility Map. *Entropy* 2017, 19, 396. [CrossRef]
- Wang, G.Q. Evaluation and analysis of high quality economic development indicators by the Analytic Hierarchy Process Model. Sci. Program. 2022, 2022, 1042587. [CrossRef]
- 22. Chongli: Greening and Pollution Control to Guard "Winter Olympics Blue". Available online: https://www.zjk.gov.cn/content/gzbs/38153.html (accessed on 11 November 2020).
- Zhao, Y.N.; Shi, C.Q.; Xu, D.F.; Kang, X.L.; Liu, X.Y.; Zhao, T.N. Variations in Negative Air Ion Concentrations Associated with Different Vegetation Types and Influencing Factors in Chongli District. *For. Res.* 2018, *31*, 127–135. [CrossRef]
- 24. Yang, S.P.; Han, H.D.; Wang, F.T.; Bi, Y.Q.; Wang, X. Preliminary evaluation of snow storage in Chongli District, Zhangjiakou City, Hebei Province. J Glaciol. Geocryol. 2021, 43, 1253–1266. [CrossRef]
- Lei, X.D.; Tang, M.P.; Lu, Y.C.; Hong, L.X.; Tian, D.L. Forest inventory in China: Status and challenges. *Int. For. Rev.* 2009, 11, 52–63. [CrossRef]
- 26. Shan, X.X.; Zheng, S.X.; Ma, Y.L.; Cao, C.F.; Li, H.J. Types of low function plantation and the construction of the evaluation system in eastern mountainous area of Qinghai. *J. Qinghai Univ.* **2018**, *36*, 15–21. [CrossRef]
- 27. Xie, J.Q. Study on Damaged Forest Evaluation and Modification Technology in Beijing Low Mountain Area; Beijing Forestry University: Beijing, China, 2016; 39p.
- Zhou, J.Q.; Jia, H.T.; Zhu, J.Z. Establishment of Ecological Assessment Indexes System for Reconstruction Project for Deteriorated Forest in Western Hills of Beijing. *Res. Soil Water Conserv.* 2011, 18, 248–253.
- 29. Wang, N.J.; Bao, Y.Q. Modeling forest quality at stand level: A case study of loess plateau in China. *For. Ecol. Manag.* 2011, 13, 488–495. [CrossRef]
- Guo, N.; Xing, S.H.; Ji, W.Y.; Cui, G.F.; Ze, L.G.; Wang, M.; Xue, Q.; Jiang, X.M. A method for forest resources quality evaluation and its application in Miyaluo forest regions Western Sichuan. *Acta Ecol. Sin.* 2010, 30, 3784–3791.
- Huang, G.S.; Wang, X.J.; Sun, Y.J.; Wei, J.X.; Sun, T. Forestry ecoenvironmental quality evaluation in mountainous regions of Hebei Province. J. Beijing For. Univ. 2005, 5, 75–80. [CrossRef]
- Wang, N.J.; Zhang, W.H.; Tong, J.X.; Fan, S.H.; Lu, Y.C.; Callie, J.S. Forest Quality Evaluation in Caijiachuan State Forest Station on Loess Plateau Scientia. Sci. Silvae Sin. 2010, 46, 7–13. [CrossRef]
- 33. Shang, T.C.; Gao, B.B.; Li, P.X.; Zhang, Y. Urban Land Intensive Utilization Evaluation Based on AHP and Entropy Method. J. Univ. Electron. Sci. Technol. 2009, 11, 6–9. [CrossRef]
- 34. Wu, Y.W.; Li, Y.J.; Zhang, L.Y.; LI, H.; Xi, B.D.; Wang, L.; Li, C.L. Assessment of lakes ecosystem health based on objective and subjective weighting combined with fuzzy comprehensive evaluation. *J. Lake Sci.* **2017**, *29*, 1091–1102. [CrossRef]
- 35. Li, S.; Wei, H.; Ni, X.L.; Gu, Y.W.; Li, C.X. Evaluation of urban human settlement quality in Ningxia based on AHP and the entropy method. *J. Appl. Ecol.* 2014, 25, 2700–2708. [CrossRef]
- Luo, J.G.; Xie, J.C.; Ruan, B.Q. Fuzzy comprehensive assessment model for water shortage risk based on entropy weight. J. Hydraul. Eng. 2008, 9, 1092–1097. [CrossRef]
- Ni, J.P.; Li, P.; Wei, Z.F.; Xie, D.T. Potentialities evaluation of regional land consolidation based on AHP and entropy weight method. *Trans. Chin. Soc. Agric. Eng.* 2009, 25, 202–209. [CrossRef]
- Zhao, H.X.; Zhou, X.F.; Wang, H.Y.; Zhou, H.Z. Quality of forest evaluation standard and evaluation target. J. Northeast For. Univ. 2000, 5, 58–61. [CrossRef]
- 39. Mo, K.; Zhao, T.Z.; Lan, H.Y.; Li, W. Quality assessment at sub-compartment level of forests used for timber production based on factor analysis: A case study in Jiangle National Forest Farm, Fujian Province. J. Beijing For. Univ. 2015, 37, 48–54. [CrossRef]
- 40. Zhang, F.; Zhang, L.J.; Hu, W.; Liang, C.J. Research on Forest Quality Evaluation in County Based on the Subcompartment Scale. *For. Environ. Sci.* **2020**, *36*, 21–29.
- Mekonnen, M.; Sewunet, T.; Gebeyehu, M.; Azene, B.; Melesse, A.M. GIS and Remote Sensing-Based Forest Resource Assessment, Quantification, and Mapping in Amhara Region, Ethiopia. In *Landscape Dynamics, Soils and Hydrological Processes in Varied Climates*; Springer: Cham, Switzerland, 2016; pp. 9–29.
- 42. Liu, X.G.; Chen, W.J. Research on index system of Health Evaluation on Forest Eco-Economic System. J. Ecol. Environ. 2011, 5, 164–168.
- Shi, X.; Tan, Y.M.; Li, Y.F. Study on the Evaluation System of Forestry Afforestation in Hunan Province. *J. Hunan Technol. Univ.* 2019, 33, 85–90. [CrossRef]
- Du, Z.; Gan, S.S.; Hu, J. Comprehensive Evaluation of Forest Resources Quality in China. J. Cent. South For. Invent. Plan. 2018, 37, 1–5. [CrossRef]
- 45. Liu, M.Y.; Wang, X.L.; Feng, Z.K.; Yu, D.H. Estimation of Laotudingzi nature reserve forest volume based on principal component analysis. J. Cent. South For. Technol. 2017, 37, 80–83. [CrossRef]
- 46. Feng, J.G.; Wang, J.S.; Yao, S.C.; Ding, L.B. Dynamic assessment of forest resources quality at the provincial level using AHP and cluster analysis. *J. Comput. Electron. Agric.* **2016**, 124, 184–193. [CrossRef]

- Gong, L.; Zhang, Z.D.; XU, C.Y. Developing a Quality Assessment Index System for Scenic Forest Management: A Case Study from Xishan Mountain, Suburban Beijing. *Forests* 2015, 6, 225–243. [CrossRef]
- Felton, A.; Nilsson, U.; Sonesson, J.; Felton, A.M.; Roberge, J.M.; Ranius, T.; Ahlstrom, M.; Bergh, J.; Bjorkman, C.; Boberg, J.; et al. Replacing monocultures with mixed-species stands: Ecosystem service implications of two production forest alternatives in Sweden. *Ambio* 2016, 45, 124–139. [CrossRef]
- 49. Löf, M.; Madsen, P.; Metslaid, M.; Witzell, J.; Jacobs, D.F. Restoring forests: Regeneration and ecosystem function for the future. *New For.* **2019**, *50*, 139–151. [CrossRef]
- 50. Chiaradia, E.A.; Vergani, C.; Bischetti, G.B. Evaluation of the effects of three European forest types on slope stability by field and probabilistic analyses and their implications for forest management. *For. Ecol. Manag.* **2016**, *370*, 114–129. [CrossRef]
- 51. Ribeiro, S.; Cerveira, A.; Soares, P.; Fonseca, T. Natural Regeneration of Maritime Pine: A Review of the Influencing Factors and Proposals for Management. *Forests* **2022**, *13*, 386. [CrossRef]
- 52. Długosiewicz, J.; Zając, S.; Wysocka, F.E. Evaluation of the natural and artificial regeneration of Scots pine *Pinus sylvestris* L. stands in the Forest District Nowa Deba. *For. Res. Pap.* **2019**, *80*, 105–116. [CrossRef]
- 53. Staples, T.L.; Mayfield, M.M.; England, J.R.; Dwyer, J.M. Comparing the recovery of richness, structure, and biomass in naturally regrowing and planted reforestation. *Ecol. Restor.* 2020, *28*, 347–357. [CrossRef]
- 54. Zhang, J.Z.; Fu, B.J.; Stafford, S.M.; Wang, S.; Zhao, W.W. Improve forest restoration initiatives to meet Sustainable Development Goal 15. *Nat. Ecol. Evol.* **2021**, *5*, 10–13. [CrossRef]
- Jacobs, D.F.; Oliet, J.A.; Aronson, J.; Bolte, A.; Bullock, J.M.; Donoso, P.J.; Landhäusser, S.M.; Madsen, P.; Peng, S.; Rey-Benayas, J.M.; et al. Restoring forests: What constitutes success in the twenty-first century? *New For.* 2015, 46, 601–614. [CrossRef]
- Deng, C.; Zhang, S.G.; Lu, Y.Y.; Froese, R.E.; Xu, X.J.; Zeng, J.; Ming, A.G.; Liu, X.Z.; Xie, Y.S.; Li, Q.F. Thinning effects on forest evolution in Masson pine (*Pinus massoniana Lamb.*) conversion from pure plantations into mixed forests. *For. Ecol. Manag.* 2020, 477, 118503. [CrossRef]
- 57. Ruiz, P.R.; Bravo, O.A.; López, S.E.; Bravo, F.; Del, R.M. Forest management and carbon sequestration in the Mediterranean region: A review. *For Syst.* 2017, 26, R4S. [CrossRef]
- 58. Bravo, O.A.; Ruiz, P.R.; Modrego, P.; Alonso, R.; Montero, G. Forest thinning impact on carbon stock and soil condition in Southern European populations of *P. sylvestris* L. *For. Ecol. Manag.* **2015**, *357*, 259–267. [CrossRef]
- Lu, D.L.; Wang, G.G.; Zhang, J.X.; Fang, Y.; Zhu, C.Y.; Zhu, J.J. Converting larch plantations to mixed stands: Effects of canopy treatment on the survival and growth of planted seedlings with contrasting shade tolerance. *For. Ecol. Manag.* 2018, 409, 19–28. [CrossRef]
- 60. Peñuelas, J.; Sardans, J. Global Change and Forest Disturbances in the Mediterranean Basin: Breakthroughs, Knowledge Gaps, and Recommendations. *Forests* **2021**, *12*, 603. [CrossRef]
- 61. Deng, H. Spatial-Temporal Model and Risk Zoning of Forest Fire in Heilongjiang Province; Beijing Forestry University: Beijing, China, 2012; 47p.
- 62. Raposo, M.A.M.; Gomes, C.J.P.; Nunes, L.J.R. Selective Shrub Management to Preserve Mediterranean Forests and Reduce the Risk of Fire: The Case of Mainland Portugal. *Fire* **2020**, *3*, 65. [CrossRef]
- Puettmann, K.J.; Wilson, S.M.; Baker, S.C.; Donoso, P.J.; Drössler, L.; Amente, G.; Harvey, B.; Knoke, T.; Lu, Y.C.; Nocentini, S.; et al. Silvicultural alternatives to conventional even-aged forest management—What limits global adoption? *For. Ecosyst.* 2015, *2*, 8. [CrossRef]
- 64. Peng, S.L.; Lyu, J.H.; Chen, C.D.; Qi, G.; Zhao, G.Q. Naturalness assessment of the main forest types in the Baotianman National Nature Reserve. *Acta Ecol. Sin.* **2016**, *36*, 8164–8173. [CrossRef]
- Yang, X.X.; Kang, X.G.; Du, Z.; Bao, Y.J. SBE method-based forest landscape aesthetic quality evaluation of Changbai Mountain. J. Northwest A&F Univ. 2012, 40, 86–90. [CrossRef]
- 66. Liu, M.; Zhou, Y.Y.; Lu, C.X. Changes in drought trends in Zhangjiakou due to global climate change. *Pratac. Sci.* **2020**, *37*, 1416–1423. [CrossRef]